

Class Environmental Assessment for Remedial Flood and Erosion Control Projects

Conservation Ontario

January 2002 Amended June 2013 Amended February 2024

TABLE OF CONTENTS

PREF	ACE		
Part I:	: CLASS	ENVIRONMENTAL ASSESSMENT	1
1.0	CONS	ERVATION AUTHORITY PLANNING CONTEXT	1
	1.1	Legislative Mandate	1
	1.2	Watershed Plans, Strategies, Policies and Programs	3
	1.2.1	Watershed Plans and Strategies	3
	1.2.2	Policies	4
	1.2.3	Programs	4
	1.2.4	Status under the Environmental Assessment Act	5
	1.2.5	Coordination with Federal Assessment Process	5
	1.3	Funding and Approval Mechanisms	e
2.0		ICATION OF THE CLASS ENVIRONMENTAL ASSESSMENT TO REMEDIAL FLOOD ANI TROL PROJECTS	
	2.1	Need for Remedial Flood and Erosion Control Projects	7
	2.2	Justification of the Class Environmental Assessment Approach	8
	2.3	Description of the Undertakings Within the Class	8
	2.4	Proponents of the Class Environmental Assessment	11
3.0	PLAN	NING AND DESIGN PROCESS	12
	3.1	Conservation Authority Planning Process	12
	3.1.1	Problem Identification	12
	3.1.2	Preliminary Site Analysis	12
	3.1.3	Evaluation of Possible Conservation Authority Program Options	12
	3.1.4	Selection of a Preferred Conservation Authority Program Option	13
	3.2	Initiation of the Class Environmental Assessment Process	13
	3.3	Examination of the Environmental Planning and Design Principles	14
	3.4	Review of the Selection of Conservation Authority Program Options	17
	3.5	Preparation of a Baseline Environmental Inventory	17
	3.6	Evaluation of Alternative Methods For Carrying Out Remedial Project	18
	3.7	Selection of a Preferred Alternative	18
	3.7.1	Detailed Environmental Analysis of the Preferred Alternative	
	3.7.2	Selection of Documentation Level	
	3.8	Addenda to Environmental Study Reports and Project Plans	
	3.9	Effects Monitoring	
	3.9.1	Construction Monitoring and Requirements for Follow-up	
	3.9.2	Post Construction Monitoring	27
4.0	OPPO!	RTUNITIES/PROVISIONS FOR INVOLVEMENT	28
	4.1	Opportunities for Participation	28
		Providing Information	
		Requesting Information	
		Responding to Concerns Raised	
		Addressing Capacity	
	4.1.2	Public Participation	
	4.1.3	Interested Persons	
	4.1.4	Conservation Authority Contact Group Participation	33

	4.1.5 4.2	Community Liaison Committee Participation. Public Notification Requirements.	
5.0	TRAN	SITION PROVISIONS	40
6.0	DURA	TION OF PROJECT AUTHORIZATION	40
7.0	SECTI	ON 16 ORDERS	40
8.0	OPER A	ATION, MAINTENANCE OR RETIREMENT	42
9.0	EMER	GENCY MEASURES	43
10.0	CLASS	S ENVIRONMENTAL ASSESSMENT EFFECTIVENESS MONITORING AND REPORTING	43
11.0	AMEN	IDING CLASS EA DOCUMENTS	
	11.1	Five Year Review of Class Environmental Assessment	46
PART	II: DESC	CRIPTION OF UNDERTAKINGS WITHIN THE CLASS	47
I R	IVERIN	E FLOODING	47
	i)	Prevent Entry of Floodwater	
	ii)	Modify River Ice Formation and/or Break-up Processes	47
	iii)	Increase Hydraulic Capacity of Waterway	
	iv)	Divert Water From Area	48
	v)	Increase Upstream Storage	48
П	RIVER	INE AND VALLEY SLOPE EROSION	49
	i)	Reduce Erosive Energy of Channel Flows	
	ii)	Protect From Erosive Energy of Channel Flows	49
	iii)	Stabilize Bank or Slope	50
III	SHOR	ELINE FLOODING	50
	i)	Prevent Entry of Floodwaters	50
	ii)	Reduce Wave Energy	51
IV	SHOR	ELINE EROSION	52
	i)	Reduce Wave Energy and Enhance Natural Processes	
	ii)	Protect Shore From Wave Energy	
	iii)	Stabilize Bank or Slope	
APPE	NDIX A:	TABLE A: IDENTIFYING EXPERT FEDERAL AUTHORITIES	55
APPE	NDIX B:	BASELINE ENVIRONMANTAL INVENTORY	57
APPE	NDIX B:	BASELINE ENVIRONMENTAL INVENTORY CHECKLIST	58
APPE	NDIX C	REFERENCE INFORMATION	60
APPE	NDIX D	PROJECT PLAN FORMAT	74
APPE	NDIX E	Sample Notification Forms	75

APPENDIX F: Propon	ent Conservation Authority Evaluation Form	
APPENDIX G	ENVIRONMENTAL STUDY REPORT FORMAT	
APPENDIX H:	COMMUNITY LIAISON COMMITTEE REPORT EXAMPLE FORMAT	
APPENDIX I: 0	COMMUNITY LIAISON COMMITTEE, GUIDELINES FOR ADMINISTRATIONAND OPERATION 84	
APPENDIX J	GLOSSARY OF TERMS85	
APPENDIX K	93	
Issues and Outo	comes of Class Environmental Assessment for Remedial Flood and Erosion Control Projects Review 93	
FIGURES		
Figure 1A	"Planning and Design Process Selection of a Program Option"	18
Figure 1B	"Planning and Design Process Class Environmental Assessment"	19
Figure 1C	"Planning and Design Process Construction and Monitoring"	29
TABLES		
Table 1	Examples of Class of Undertakings	12
Table 2	"Detailed Environmental Analysis"	23
Table 3	Summary of Notification and Documentation Requirements under the Class EA	41

PREFACE

The purpose of this *Class Environmental Assessment* (Class EA) document is to fulfill the requirements of the *Environmental Assessment Act* (*EAA*) to specify a planning and design process which ensures that *environmental effects* are considered when undertaking *remedial flood and erosion control projects*. It sets out procedures and environmental planning principles to be followed to plan, design, evaluate, implement, and monitor a project within this class of *undertakings*.

In December 1985, the Ministry of the Environment (MOE) (now the Ministry of the Environment, Conservation and Parks (MECP) or the "Ministry") approved a *Class Environmental Assessment for Water Management Structures* prepared by the Association of Conservation Authorities of Ontario (ACAO) onbehalf of its members. It was approved for a five year period, ending December 1990. This approval expired and in 1993 a revised document entitled "Class Environmental Assessment for Remedial Flood and Erosion Control Projects" was approved for a five year period.

An extension of the approval was granted to February 3, 2000, and a further extension was requested in July 1999. On May 31, 2000, the then Minister of the Environment, with the concurrence of Cabinet, approved the continued use of the *Class EA for Remedial Flood and Erosion Control Projects* (ACAO, 1993) until it was reviewed and approved and subject to the submission of this Class EA before August 4, 2001.

In preparing the Class EA, Conservation Ontario (now CO previously known as ACAO) endeavored to meet all of the requirements of the *EAA* and to address all deficiencies which were found in the previous document and identified in the approved Terms of Reference. The revisions to the Class EA addressed the issues identified in the *Proposed Terms of Reference* (CO, May 19, 2000; Approved September 1, 2000) which served as a benchmark for review of the 1993 Class EA and this Class EA as submitted to the Ministry for approval.

CO's Five-Year Review Report of the Class EA was submitted to the Ministry on January 31, 2007. The Five-YearReview Report identified minor amendments to the Class EA to ensure that it remains current and relevant.

The Ministry's review of the Five-Year Review Report was received by CO on June 1, 2007. The Ministry circulated the Five-Year Review Report to those agencies that may be impacted by the proposed amendments; the review included comments submitted from Ministry staff, the Canadian Environmental Assessment Agency (now the Impact Assessment Agency of Canada), and the Ontario Secretariat for Aboriginal Affairs (now the Ministry of Indigenous Affairs). The review stated that *following Conservation Ontario's response to this letter, a Notice of Proposed amendment will be posted on the Environmental Bill of Rights for a period of 30 days.*Based upon the comments received, the Minister of the Environment may approve, deny, or revise the proposed amendments to the Class EA document, and may do so inconsultation with Conservation Ontario."

The Ministry was advised that the additional amendments proposed by Ministry staff, the Canadian Environmental Assessment Agency and the Ontario Secretariat for Aboriginal Affairs was supported by CO. Because the amendments proposed were of a relatively minor nature, the Ministry did not proceed with posting them for *public* comment on the Environmental Registry. Rather, they were posted on the Ministry's then "EA Activities" website for *public* review in June 2008. Only minor comments were received in response to the posting. The (then) Minister of the Environment approved the amendments to CO's Class EA in July 2009.

The document has been prepared for all Conservation Authorities in the Province of Ontario within themeaning of the *Conservation Authorities Act*, including the current 36 Conservation Authorities:

Ausable Bayfield Lower Trent
Cataraqui Region Maitland Valley
Catfish Creek Mattagami Region
Central Lake Ontario Mississippi Valley
Conservation Halton Niagara Peninsula
Credit Valley Nickel District

Crowe Valley

Essex Region

Ganaraska Region

Grand River

Grey Sauble

Hamilton Region

Nottawasaga Valley

Otonabee Region

Quinte Conservation

Raisin Region

Rideau Valley

Hamilton Region Rideau Valley
Kawartha Region St. Clair Region
Kettle Creek Saugeen Valley
Lake Simcoe Region Sault Ste. Marie
Lakehead Region South Nation

Long Point Region Toronto and Region Lower Thames Valley Upper Thames

Approval of this Class EA will allow Conservation Authorities to undertake *remedial flood and erosion control projects* in accordance with the planning and design process set out in this Class EA. This therefore becomes a self-assessment process, involving Indigenous, *public* and agency *consultation*, which Conservation Authorities will use when undertaking *remedial flood and erosion control projects*.

Terms which are italicized font have particular meanings within the context of this Class EA document. Italicized terms are defined in the Glossary (Appendix J).

1.0 CONSERVATION AUTHORITY PLANNING CONTEXT

This section describes the overall *watershed planning* and management activities of Conservation Authorities. The aim is to clarify the relationship between the broader, on-going planning process, routinely carried out by a Conservation Authority, and the remedial *flood* and *erosion* control planningprocess, which is the subject of this Class EA.

The *Conservation Authorities Act*, passed in 1946, provided the means by which the Province and the municipalities of Ontario could join together to form a Conservation Authority within a specified area to undertake programs for natural resource management. There are now 36 Conservation Authorities that have formed under the *Conservation Authorities Act*. Section 1.1 describes more fully the Conservation Authorities' legislative mandate. Three fundamental strengths of a Conservation Authority are recognized in the legislation:

- i) local initiative and involvement;
- ii) the watershed as a management unit; and
- iii) a provincial/municipal partnership and *commitment* to resource management.

Conservation Authorities have been formed in response to interest expressed by the residents of a particular *jurisdiction*. This emphasis on "local initiative and involvement" is reflected in the administrative framework of Authorities, by the election and appointment of municipal representatives to be Members of the Full Conservation Authority Committee and/or Advisory Committees. These committees have the decision-making powers of the Conservation Authority.

Conservation Authorities, for the most part, are established on the basis of *watershed* boundaries, as opposed to political boundaries, and their *jurisdiction* may include one or more *watersheds*. Organization ona *watershed* basis enables the Conservation Authorities to take into account the natural unity of the *watershed* and the interdependencies between land and water systems. To clearly identify and carry out their resource management interests, Conservation Authorities prepare *watershed* plans, policies and programs. These are described in Section 1.2.

As a "provincial/municipal partnership", Conservation Authority funding and program priorities are generated at both the local and provincial level. Section 1.3 discusses the various funding arrangements of Conservation Authorities.

1.1 Legislative Mandate

The Conservation Authorities Act (R.S.O. 1990, c. C.27) provides the basic mechanisms for establishing and administering a Conservation Authority and is administered by the Ministry of Natural Resources and Forestry. Section 0.1 of the Act states that, "The purpose of this Act is to provide for the organization and delivery of programs and services that further the conservation, restoration, development and management of natural resources in watersheds in Ontario". Section 20 of the Act sets out the objects of a Conservation Authority:

- 20 (1) The objects of an authority are to provide, in the area over which it has jurisdiction,
 - (a) the mandatory programs and services required under section 21.1;
 - (b) any municipal programs and services that may be provided under section 21.1.1; and
 - (c) any other programs or services that may be provided under section 21.1.2.

Ontario Regulation 686/21 under the *Conservation Authorities Act* provides the mandatory programs and services delivered by Conservation Authorities. As part of this broad mandate, Conservation Authorities are the agency considered to have prime responsibility for water management, in terms of water quantity and related hazards. To carry out their water management responsibility, Conservation Authorities have two types of powers - administrative and regulatory.

1. Administrative

Subsection 21(1) of the *Conservation Authorities Act* sets out the administrative powers of a Conservation Authority:

- "(a) to research, study and investigate the *watershed* and to support the development and implementation of programs and services intended to further the purposes of this Act;
- (b) for any purpose necessary to any project under consideration or undertaken by the authority, to enter into and upon any land, with consent of the occupant or owner, and survey and take levels of it and make such borings or sink such trial pits as the authority considers necessary;
- (c) to acquire by purchase, lease or otherwise any land that it may require, and, subject to subsection (2) and (4), to sell, lease or otherwise dispose of land so acquired;
- (d) despite subsection (2) to lease for a term of five years or less, land acquired by the authority;
- (e) to purchase or acquire any personal property that it may require and sell or otherwise deal therewith:
- (f) to enter into such agreements for the purchase of materials, employment of labour and other purposes as may be necessary for the due carrying out of any project or to further the authority's objects;
- (g) to enter into agreements with owners of private lands to facilitate the due carrying out of any project;
- (h) to determine the proportion of the total benefit afforded to all the participating municipalities that is afforded to each of them:
- (i) to erect works and structures and create *reservoirs* by the construction of dams or otherwise;
- (j) to control the flow of surface waters in order to prevent *floods* or pollution or to reduce the adverse effects thereof;
- (k) to alter the course of any river, canal, brook, stream or watercourse, and divert or alter, as well temporarily as permanently, the course of any river, stream, road, street or way, or raise or sink its level in order to carry it over or under, on the level of or by the side of any work built or to bebuilt by the authority, and to divert or alter the position of any water-pipe, gas-pipe, sewer, drain or any telegraph, telephone or electric wire or pole;
- (l) to use lands that are owned or controlled by the authority for purposes, not inconsistent with its objects, as it considers proper;
- (m) to use lands owned or controlled by the authority for park or other recreational purposes, and to erect, or permit to be erected, buildings, booths, and facilities for such purposes and to make charges for admission thereto and the use thereof;
- (m.1) REPEALED;
- (n) to collaborate and enter into agreements with ministries and agencies of government, municipal councils and local boards and other organizations and individuals;
- (o) to plant and produce trees on Crown Lands with the consent of the Minister, and on other lands with the consent of the owner, for any purpose;
- (p) REPEALED;
- (q) generally to do all such acts as are necessary for the due carrying out of any project or as may be desirable to further the objects of the authority."

2. Regulatory

Under subsection 28(1) of the *Conservation Authorities Act*, "subject to the approval of the Minister, an authority may make regulations applicable in the area under its jurisdiction",

..

- (b) prohibiting, regulating or requiring the permission of the authority for straightening, changing, diverting or interfering in any way with the existing channel of a river, creek, stream or watercourse, or for changing or interfering in any way with a wetland;
- (c) prohibiting, regulating or requiring the permission of the authority for development if, in the opinion of the authority, the control of flooding, erosion, dynamic beaches or pollution or the conservation of land may be affected by the development.

...

Commonly referred to as the Development, Interference and Alteration Regulations for all Conservation Authorities (Ontario Regulations 42/06, 146/06 to 148/06, 150/06 to 153/06, 155/06 to 172/06, 174/06 to 182/06 and 319/09), consistent with Ontario Regulation 97/04 under the *Conservation Authorities Act*, these *regulations* regulate activities in river and stream valleys, waterfronts, and *wetlands*. These *regulations* do not control land use, as this is the responsibility of the municipalities and planning boards of Ontario. Conservation Authorities examine the technical feasibility of proposed activities from a water management perspective, while the municipal land use planning process examines proposals from the point of view of relevant social, economic, and environmental matters.

1.2 Watershed Plans, Strategies, Policies and Programs

To carry out their mandate under the *Conservation Authorities Act*, Conservation Authorities have devoted considerable effort to identifying the goals and objectives that guide their action and the means of achieving these by preparing *watershed* plans, strategies, policies and programs.

1.2.1 Watershed Plans and Strategies

To fulfill its responsibility under the *Conservation Authorities Act*, each Conservation Authority has prepareda watershed plan for its jurisdiction. The watershed plan contains an inventory of the watershed jurisdiction and documents the goals and objectives of the Conservation Authority in attaining the wise use and management of these resources. Effective implementation of the watershed plan requires the commitment of the local municipalities and other appropriate agencies.

Watershed management planning is an evolving and iterative process to accommodate for changing conditions, both natural and man-made, within the *watershed*.

Some Conservation Authorities have entered into a process of preparing strategic plans. These are developed, using an open *public* process, to identify the direction to be taken to protect and enhance *watershed* health. *Watershed* and *subwatershed* planning have emerged as a key recommendation of the strategies that havebeen completed.

Watershed planning is a process whereby the important physical and biological relationships are considered in conjunction with existing and changing land use, to determine what is necessary to protect or enhance the existing or desired ecology within the *watershed*. The plan reflects local, regional, provincial and federal interests as well as the environmental, social and economic needs of the municipality and the *public*.

Subwatershed planning is generally applied in areas that are experiencing significant development pressure. Subwatershed plans result in a much more detailed analysis of issues. The subwatershed plan could contain recommendations concerning stormwater management facilities, stream corridor rehabilitation, natural areas and linkage protection etc. and as it seems to be triggered by development, the scale of the planning area would be confined to much smaller units such as a catchment basin for a larger watershed.

Conservation Authorities who have *jurisdiction* on the Great Lakes have also prepared Shoreline Management Plans, which are specific planning documents dealing with the shoreline area. Similar to a *watershed* plan, these document the goals and objectives of the Conservation Authority in attaining the wise use and management of these shoreline resources.

The *watershed* plan and the shoreline management plan or *watershed* strategy (where applicable) establish each of the 36 Conservation Authorities approach to the implementation of its resource management mandate.

Upfront *public* input into the planning and decision making process for formulating these plans is both desirable and necessary. The *public* is involved throughout the plan's formulation and plays an important decision making role. The result is a community based vision of what the *watershed* or shoreline should look like in the future and identifies targets of how to achieve this vision.

It is possible that these broad planning processes may identify a situation potentially requiring remedial *flood* or *erosion* control or other environmental enhancement measures. The process as outlined in Section 3.1 of this document must be followed to confirm that the action needed is a remedial *flood* and/or *erosion* control measure as described in Section 2.3. With this confirmation, the Class EA process is initiated. Since the situation was identified through the broad *watershed*/sub*watershed* or shoreline planning processes then current Conservation Authority staff and *public* knowledge (assuming that the Class EA process is initiated within a sufficiently short timeframe) should facilitate the Class EA process.

1.2.2 Policies

To assist in achieving its goals and objectives, each Conservation Authority formulates a set of policies, tailored to the local physical, economic, and social conditions of the Conservation Authority's *jurisdiction*. There are three general policy areas under which programs are developed: water management policies; water and land management policies, and "other" (relating primarily to recreation andeducation).

1.2.3 Programs

Programs in the water management policy category have both preventative and protective means by which to achieve their goals. The preventative components of the Flood Control and Erosion Control Programs receive more emphasis, as they are intended to ensure that new development will not be subject to *flood* and *erosion* hazards and that new development will not impose *flood* and *erosion* hazards on other parts of the *watershed* (i.e., upstream or downstream). Conservation Authorities use a range of methods to carry out the preventative aspects of these programs, including: a) Development, Interference and Alteration Regulations for all Conservation Authorities (Ontario Regulations 42/06, 146/06 to 148/06, 150/06 to 153/06, 155/06 to 172/06, 174/06 to 182/06, and 319/09) consistent with Ontario Regulation 97/04 of the *Conservation Authorities Act*), which are administered from the perspective of water management and related hazards; b) Conservation Authority participation in the municipal plan input and review process as a commenting agency pursuant to applications submitted for approval under the *Planning Act*; c) Land acquisition programs; d) Flood Forecasting/Warning programs; and e) regular on-site inspection programs forstructural integrity.

The protective components of the Flood Control and Erosion Control programs address existing problems. Where *flooding* or *erosion* poses a *public* safety *risk* to homes or private property, remedial works may be proposed.

Remedial flood and erosion control projects refer to those projects undertaken by Conservation Authorities, which are required to protect human life and property, in previously developed areas, from an impending flood or erosion problem.

Conservation Services and Wetland Management Programs that support the Water and Land Management Policy Area primarily carry out the Conservation Authorities' land management interests. However, these activities also have direct benefits to the Conservation Authorities' role in water management. Conservation Services projects, such as agricultural soil *conservation* measures and streambank *sediment* control, limit the *sediment* loadings in watercourses, resulting in a potential for improved water quality and aquatic *habitat*. A reduction in *sediment* loading to a watercourse also represents a lower potential for flooding, due to the reduced rate of downstream *sedimentation* and associated reduction in the *channel*'s *hydraulic* capacity. Other Conservation Services projects involving tree planting and *wetland* management, benefit terrestrial and aquatic *habitat*, as well as provide for on-site *flood* storage. Projects under the conservation services and *wetland* management programs are often planned or designed with significant *public\agency* involvement and follow an environmental assessment type planning approach.

Through their recreation and education programs, Conservation Authorities attempt to increase *public* awareness of the benefits of conservation and the hazards associated with flooding and *erosion*.

1.2.4 Status under the Environmental Assessment Act

A Conservation Authority is defined as a *public body* by the regulations under the *EAA*, and as such, its activities to which this Class EA applies or that are designated as Part II.3 projects must be planned in accordance with the *EAA*. *Remedial flood and erosion control projects* are the subject of this Class EA planning document.

The use of this Class EA is restricted to those *flood* and *erosion undertakings* which are remedial in nature, as described in section 2.3 (*Description of Undertakings within the Class*).

The regulations under the EAA set out the projects designated as Part II.3 projects, for which a comprehensive EA must be prepared under Part II.3 unless otherwise specified under the Act or its regulations. Refer to the regulations for details.

Where a proponent considers an *undertaking* to which this Class EA applies to have the potential for significant effects that are not predictable without detailed study, the proponent may apply for approval to proceed with the project under Part II.3 of the *EAA* instead of completing this Class EA process. The application for approval under Part II.3 involves the preparation of a comprehensive environmental assessment.

Previously, Regulation 334 exempted certain *undertakings* from the *EAA* (e.g., floodproofing and certain campground development by a Conservation Authority, among other *undertakings*). The Conservation Authority activities described in that regulation, which is now revoked, were not and continue not to be *undertakings* to which this Class EA applies.

1.2.5 Coordination with Federal Assessment Process

It is possible that a project subject to this Class EA process is also subject to a federal assessment process. In this case it is likely a coordinated EA will be conducted. The intent of coordination is to avoid duplication in processes for the same project, address information and consultation requirements of both the Class EA and the federal process, and to ensure that the project receives the appropriate level of review.

In such cases, this Class EA process should be coordinated with other applicable formal approval processes as effectively as possible to avoid duplication. The intent of these coordinating efforts is to produce a single body of documentation of environmental impacts and mitigation measures that will meet the information needs of both the federal and provincial governments.

1.3 Funding and Approval Mechanisms

Funding for Conservation Authorities, as outlined in the *Conservation Authorities Act*, is based upon municipal and provincial funding arrangements and is secured with project approval. There are three basic sources of *remedial project* funding, including:

- Provincial Ministry of Natural Resources and Forestry Funding comes from the province in the form of grants for which rates vary regionally. Projects are prioritized on a province wide basis for this funding. In this regard, requests for funding are submitted to the Ministry of Natural Resources and Forestry and are ranked based upon the specific benefits of the *remedial project*. Not all requests will receive funding in any given year. Where the project involves money granted by the Minister, prior to receiving this funding,technical approval of the project must be received from the Minister of Natural Resources and Forestry.
- Municipal Levies The balance of the funding is generally raised from the member municipalities as a levy. Apportionment of the levy among municipalities is based upon the proportional benefit received. The benefiting municipality(ies) must obtain approval for the remedial project from its (their) Council(s) prior to providing the Conservation Authority with a Special Benefiting Levy.
- Other Contributions *Remedial projects* are in most cases, undertaken by the Conservation Authorityin a partnership with the landowner, therefore, Conservation Authorities have arrangements whereby private landowners or local groups may contribute portions of a project's cost. As well, partial funding may be obtained through other federal or provincial government programs for specific aspects of the *undertaking* (e.g., fisheries improvements).

These funding and approval mechanisms reflect the provincial/municipal partnership that generally must exist for these projects to be undertaken. These approvals would follow the completion of the applicable Class EA requirements for the *undertaking*.

2.0 <u>APPLICATION OF THE CLASS ENVIRONMENTAL ASSESSMENT TO REMEDIAL FLOOD AND</u> EROSION CONTROL PROJECTS

This section will discuss the need for *remedial flood and erosion control projects* and will provide a justification for applying the Class EA approach to such projects. In addition, this section will provide a description of the kinds of projects that are included in this Class EA.

2.1 Need for Remedial Flood and Erosion Control Projects

Under natural conditions, all lands along watercourses and shorelines are subject to periodic flooding. Bank/bluff instability and *erosion* (collectively referred to as "*erosion*" problems in this document) along watercourses and shorelines also occur due to natural causes. Land use practices have tended to aggravate *flood* and *erosion* problems. These practices include deforestation, agricultural land clearing, urbanization, and the filling and draining of *wetlands*. These activities have acted to significantly alter the natural hydrological regime of watercourses. Increase in total volume of *surface runoff*, in combination with increased flow velocities and *flood* frequency, in turn have increased the energy available for river valley *erosion*.

The Provincial Government, Ontario's municipalities, and Conservation Authorities have recognized that these natural processes can pose hazards to *public* safety and have formulated policies and *regulations* pertaining to *flood plain* management and to ensure that land use practices throughout a *watershed* have regard for water management concerns. To the extent possible under the Conservation Authority mandate, Authorities continue to regulate new development in *flood* plains and to have *flood* plains recognized in all components of the municipal land use planning process to eliminate the need for future *remedial flood and erosion control projects*.

Prior to Euro-Canadian settlement, Indigenous peoples established settlements and/or seasonal camps along watercourses and shorelines. These *flood* plain areas offered many advantages. They were in close proximity to sources of food, drinking water, and transportation routes. Early Euro-Canadian settlers favoured these areas for many of the same reasons and because these regions provided a ready source of power. Since these historic beginnings, many towns and cities in Ontario have been established, totally, or in part, in river valley *flood* plains or along lake shorelines.

Flooding and bank instability/erosion can result in the following critical problems:

- risk to human life
- property damage
- damage or disruption of various corridors including roads, highways, bridges, pipelines, storm and sanitary sewers, telephone and hydro lines, etc.
- damage to surface water intakes and quality of water received there

The potential *risk* to *public* safety associated with *flood* and bank instability/*erosion* is a fundamental concern of Conservation Authorities. Furthermore, Conservation Authorities recognize that flooding and *erosion* can result in the following ancillary problems:

- sedimentation of watercourses and coastal wetland areas
- degradation of aquatic habitats, such as fish spawning grounds
- loss of fertile soil, and the destruction of terrestrial vegetation and associated habitat resources
- loss of natural shoreline protective features such as beaches, berms and dunes
- imbalances in natural processes which provide aquatic and terrestrial habitat
- personal hardship and severe social disruption
- impacts to or loss of cultural heritage resources, including built heritage resources (bridges, mills and

Preventative aspects of Conservation Authorities' *flood* and *erosion* control programs serve to ensure that new development will be safe from *flood* and *erosion* hazards. However, given the reality of historical development in close proximity to watercourses or shorelines, preventative aspects of the Conservation Authorities' *flood* and *erosion* control programs, such as Development, Interference with Wetlands and Alterations to Shorelines and Watercourses Regulations, planning controls, reforestation, or land acquisitionmay not be adequate or viable to provide for *public* safety. Therefore, where existing development is at *risk*, some form of *remedial project* may be necessary.

2.2 Justification of the Class Environmental Assessment Approach

Common elements are recognized in addressing *flood* and *erosion* problems, not only within a Conservation Authority, but from one Conservation Authority to another. Therefore, one coordinated approach to environmental assessment by all 36 Conservation Authorities is appropriate.

The Class EA approach is considered a suitable means for the planning of remedial *flood* and *erosion* control projects, because such projects:

- have a common process of planning, design, approval, construction, operation and monitoring; and,
- have a generally predictable range of effects, which, though significant enough to require environmental assessment, are generally responsive to standard mitigation measures.

Twenty years of experience have demonstrated that using the Class EA approach for dealing with *flood* and *erosion* control projects is an effective way of assessing their effects on the environment. It is the responsibility of the Conservation Authority to ensure that the planning process as set out in the Class EA document is undertaken. The projects that will be assessed are those with predictable *environmental effects* and proposed mitigation measures will be identified and documented. The Class EA process provides a consistent, streamlined, easily understood process for planning and implementing *flood* and *erosion* control projects.

The process that is implemented through approval of the Class EA ensures that the intent of the EAA is met by providing for the identification of issues and concerns, and the preferred means of addressing them, with due regard to environmental management, protection, and mitigation measures. The process also provides the flexibility to be tailored to the activity, taking into account the environmental setting, *public* interest, and unique situation requirements.

2.3 Description of the Undertakings Within the Class

This Class EA applies to *undertakings* by Conservation Authorities that are both: (i) required to protect human life and property, in previously developed areas, from an impending *flood* or *erosion* problem; and (ii) structural in nature or require capital works.

The *undertakings* to which this Class EA applies have been grouped within four problem situations. These problem situations are: *riverine* flooding, *riverine* and valley *slope erosion*, shoreline flooding, and shoreline *erosion*. Several types of solutions to these problem situations are non-structural in nature and/or do not require capital works. Such solutions are not subject to this Class EA. Table 1.0 provides examples of the types of solutions to these problem situations that are undertakings subject to this Class EA because they are structural in nature and/or require capital works. Table 1.0 is not exhaustive as it cannot anticipate new, innovative approaches of addressing these four problem situations. A more detailed description of each of the four problem situations and the *alternative methods* of addressing them can be found in Part II of this Class EA.

Riverine Flooding

Two main causes of flooding in the *riverine* system are an increase in water level from a *storm event* or rapid snow melt, and a result of the formation of ice jams, *frazil ice*, or other debris in watercourses. *Alternative remedial measures* to protect areas from flooding include preventing the entry of floodwater to a specific site, or altering the flows through the *channel* during *flood* events. Flows can be altered by increasing the *hydraulic* capacity of the watercourse, diverting water from *flood* vulnerable areas and increasing upstream storage.

• Riverine and Valley Slope Erosion

Riverine *erosion* is the result of fluvial processes which are determined by the watercourses flow and the *sediment* mixture of the watercourses bed and banks. Bluff/bank instability problems can also occuralong river or stream banks as a result of *weathering*, internal drainage problems, or the removal of stabilizing vegetation and soil material from the surface of the *slope*. The soil type, moisture content, and *slope* geometry are important factors in determining the strength of the *slope* materials and ultimately the *slope* stability.

Alternative remedial measures to address channel/riverbank erosion include reducing the erosive energy of the channel flows at the toe of the slope or protecting the toe or channel from this erosive energy. Stabilization of the face of the slope can be achieved through the use of drainage or grading improvements.

Shoreline Flooding

Shoreline flooding varies from a river system because an additional component, that of wave action, must be considered in addition to increases in water levels. The *still water level* plus the wave action (wave uprush/runup, overtopping, ice accumulation) result in a final storm elevation.

Alternative remedial measures suitable to protect from shoreline flooding include preventing entryof floodwaters at a particular site, or reducing the wave uprush elevations by reducing wave energy offshore.

Shoreline Erosion

The *erosion* processes along the shoreline differ from those in a *riverine* system. Erosion is predominantly brought about by waves, currents, *shore geomorphology*, ice and changes in water levels. Shoreline *erosion* can result in deterioration of bluffs/banks, *dunes*, *berms* and *beaches*. The eroded *sediment* is transported along the shoreline as *littoral drift*. Protection of natural features such as *beaches*, *berms* and *dunes* are necessary in order to stop *erosion* of the backshore and coast area (bluff/banks).

Protection or creation of coastal *wetlands* along the shoreline will enhance the natural *ecosystem* and also provide a buffer against wave action by attenuating wave energy.

The type of shoreline, cohesive (clay, silt, glacial till) or non-cohesive (sandy), is very important in determining the type of *erosion* processes occurring along the shoreline. The bluff/bank instability problems along the shorelines are generally the same as along riverbanks. *Alternative remedial measures* suitable to address shoreline *erosion* include reducing wave energy and enhancing natural processes, protecting from wave energy or stabilizing the *slope* through drainage or grading improvements.

It can be seen from Table 1 that this class of *undertakings* includes *flood* and *erosion* control projects that are of a limited scale and purpose. Proponents should contact the Ministry about projects that do not fall within the

class of *undertakings* described in this section to determine applicable *EAA* requirements.

Despite the foregoing, the *undertakings* to which this Class EA applies do not include a Part II.3 project designated by section 26 of the regulation made under the EAA titled Part II.3 Projects – Designations and Exemptions, unless before the day section 29 of Schedule 6 to the *COVID-19 Economic Recovery Act*, 2020 comes into force, a process of public consultation was commenced in respect of the project in accordance with this Class EA.

TABLE 1 EXAMPLES OF CLASS UNDERTAKINGS *

PROBLEM SITUATIONS	ALTERNATIVE REMEDIAL MEASURES	EXAMPLES OF ALTERNATIVE METHODS/DESIG NS
Riverine Flooding	Prevent Entry of Flood Water Increase Hydraulic Capacity ofWaterway Modify River Ice Formation and/orBreak-up Processes Divert Water From Area Increase Upstream Storage	Berming Bridge and Culvert Alterations Bank Regrading Increase Bank Height Revetments Channel Realignment Dredging Dam Decommissioning Ice Control Booms Bypass Channel Bridge and Culvert Alterations Dry DamsWeirs
Riverine and Valley Slope Erosion	Reduce Erosive Energy of Channel Flows Protect From Erosive Energy Of Channel Flows Stabilize Bank or Slope	Instream Obstacles Decrease Gradient Drop Structures Rock Ramps Soil Bioengineering Deflectors Revetments Channel Realignments Soil Bioengineering Improve Internal Drainage

Shoreline Flooding	Prevent Entry of Floodwaters	Artificial Nourishment Dikes Seawalls Revetments
	Reduce Wave Energy	Artificial Nourishment Offshore Breakwaters (including LowCrested Breakwaters, and Islands)
Shoreline Erosion	Reduce Wave Energy and EnhanceNatural Processes Protect From Wave Energy	Artificial Nourishment Headland Beach System Offshore Breakwaters (including OffshoreLow Crested Breakwaters) Groynes Coastal Wetlands Shore Connected Breakwaters Revetments SeawallsJetty Islands
	Stabilize Bank or Slope	Soil Bioengineering Improve Internal DrainageImprove Surface Drainage Regrading of the Slope

2.4 Proponents of the Class Environmental Assessment

The *proponents* of this Class EA are Conservation Authorities within the meaning of the *Conservation Authorities Act*, and including those listed in the Preface.

A Conservation Authority may enter into an agreement with any party to plan, design and implement an *undertaking* or *undertakings* subject to this Class EA. In such cases, each/all of the parties to the agreement will be *proponents* under this Class EA and will be subject to its requirements but the Conservation Authorityis ultimately responsible for ensuring the requirements of this Class EA are met. Additionally, the subject *undertaking(s)* of such an agreement or agreements must be for the purposes of remediating a *flood* or *erosion* control problem and not for the purposes of anticipating or facilitating development.

Where there is a partnership project that meets the description of an *undertaking* to which this Class EA or any of the partners' Class EAs, applies, then the partners will decide which Class EA will be applied. If the decision is to use this Class EA, then the Conservation Authority shall provide written justification for making that decision in the Notice of Intent. If the decision is to use the Municipal Class Environmental Assessment, the Conservation Authority would have to be a co-*proponent* under that Class EA.

^{*} The alternative ways of addressing each of the four problem situations outlined in this table should be used as a "starting point" only. A full range of *alternatives* should be considered, including both traditional and innovative measures, in accordance with the Class EA planning process.

3.0 PLANNING AND DESIGN PROCESS

The previous sections outlined the relationship of *remedial flood and erosion control projects* to the overall planning and program context of Conservation Authorities. This section describes how potential projects are identified, and the specific planning process which is to be followed once a situation potentially requiring remedial *flood* or *erosion* control has been identified. This section begins by outlining the Conservation Authority planning process. It explains how the Class EA process is initiated and documents the environmental planning and design principles that are to be employed in this process. This is followed by a step by step description of the Class EA planning process.

This planning process has been outlined in flowchart form in Figure 1A, 1B and 1C. These figures should be referred to throughout this section. Section 4.0 of this Class EA, which details opportunities and provisions for *public* involvement in the planning and design process, must be consulted while reading this section.

3.1 Conservation Authority Planning Process

Conservation Authorities, in the normal course of their operations, may identify problems relating to *flood* and *erosion* control, including dams that require decommissioning. The following sections outline the means by which this occurs and describes the process which leads up to the initiation of the Class EA process.

3.1.1 Problem Identification

Conservation Authorities are normally alerted to existing or potential flooding or *erosion* problems by the general *public*, landowners, municipalities, or other agencies as well as by Conservation Authority staff as a result of *watershed* inventories, studies, or routine day to day operations.

At the request of the landowners immediately involved, and in *consultation* with adjacent property owners, the Conservation Authority is called upon to address the problem. To assess the problem and determine what course of action ought to be taken, the Conservation Authority must investigate and evaluate a reasonable range of *alternative solutions*.

3.1.2 Preliminary Site Analysis

When the Conservation Authority has been requested to address a problem involving existing development which is at *risk* from flooding or *erosion*, the problem shall be investigated by staff to determine its cause, level of *risk* to human life and property, possible solutions, and, if it is serious enough to warrant further Conservation Authority involvement, or whether the problem should be dealt with by an agency other than the Conservation Authority or through a cooperative inter-agency effort.

When it is determined that formal Conservation Authority involvement is warranted, an evaluation of possible program options (i.e., *alternative solutions*) to deal with the problem and reduce the *risk* to *public* safety in the situation shall be completed. It is recommended that an informal site meeting occur with theaffected landowner(s) to discuss *alternative solutions*.

3.1.3 Evaluation of Possible Conservation Authority Program Options

Once it has been determined that Conservation Authority involvement is necessary to deal with the concern, there are different programs by which this problem may be addressed. Regardless of the outcome of this process, it must be demonstrated that the proposed action falls within the scope of the Conservation

Authority's *watershed* plan and is consistent with policies and appropriate programs within which the proposed project may be considered to be a part.

3.1.4 Selection of a Preferred Conservation Authority Program Option

There are four possible outcomes of the previous evaluation of Conservation Authority program options. These outcomes, as shown in Figure 1A, include:

- The Conservation Authority may decide that the "do-nothing" option is the best approach at this time. This would be the case in situations where *risk* to existing development or *public* safety is determined asminimal, or where the consequences of flooding or *erosion* are not of the magnitude that require Conservation Authority involvement.
- The Conservation Authority may decide that preventative measures can be used to address the problem, or that other protective programs such as land acquisition, or *floodproofing* are appropriate todeal with the situation. If this is the case, the planning process for such a program, and any requirements of that program in relation to the *EAA* will be followed.
- The Conservation Authority may decide that a major structural work could potentially be involved in remedying the situation. If the kind of action needed is not an *undertaking* to which this Class EA applies (see Section 2.3), the Conservation Authority will refer to the regulations under the *EAA* to determine if the project is as Part II.3 project. If it is a Part II.3 project, the Conservation Authority will begin preparing an application for approval to proceed under Part II.3 of the *EAA*, which includes preparation of a terms of reference and comprehensive environmental assessment in accordance with the requirements of Part II.3 of the *EAA*.
- The Conservation Authority may determine that the action needed is a remedial *flood* and/or *erosion* control measure as described in Section 2.3. In such a case, planning shall proceed using the Class EA process described herein.

3.2 Initiation of the Class Environmental Assessment Process

The planning process outlined in the previous section, is one which occurs in Conservation Authorities' day to day activities. When it has been determined that a situation potentially requires *a remedial flood or erosion control project*, the Conservation Authority will initiate the planning and design process as outlined in the following sections, and illustrated in Figure 1B. Landowners in the area and those who have been involved in the project's initiation will be encouraged to participate in planning with the Conservation Authority throughout the project's duration.

The process includes all steps which are necessary to plan, design, evaluate, implement, and monitor a project. The decision making in this process must be traceable. Therefore, documentation occurs at each step. This documentation will be drawn together in a report detailing the project planning (Section 3.7.2).

At this point the Conservation Authority will give the first mandatory notice of the intention to undertake a *remedial flood or erosion control project* and will copy CO. As further detailed in Section 4.0 and Appendix E, this *public* notification process aims to invite *interested persons*, Indigenous Communities, agencies, and federal and provincial ministries with an interest in the project to participate in its planning with the Conservation Authority, throughout the planning process.

Proponents are required to send copies of all required project notices to CO as well as to the following email addresses:

- 1. Generic Class EA email address: ClassEAnotices@ontario.ca; and,
- 2. The Ministry's applicable Regional Class EA email address:
 - a. Central Region eanotification.cregion@ontario.ca
 - b. Eastern Region <u>eanotification.eregion@ontario.ca</u>
 - c. Northern Region <u>eanotification.nregion@ontario.ca</u>
 - d. South West Region eanotification.swregion@ontario.ca
 - e. West Central Region eanotification.wcregion@ontario.ca

3.3 Examination of the Environmental Planning and Design Principles

Conservation Authorities recognize that it is important to ensure that the planning and design of *remedial flood* and erosion control projects reflect a concern for ecosystems. This requires that emphasis be placed notonly on the prevention and mitigation of environmental impacts but also on environmental enhancement. The following principles endeavour to promote these goals. They shall be applied when implementing the planning and design process for *remedial flood and erosion control projects*.

- Remedial works shall be carried out only for the protection of existing development. These works will not be implemented for the sole purpose of facilitating future development.
- Alternative methods which replicate the natural *environment* shall be given preference over "hard" *alternatives* wherever possible, and, all projects should evaluate opportunities for enhancement of terrestrial or aquatic *habitats* as part of project design.
- Detailed technical design, as well as specific requirements for supervision and *monitoring* of projects undertaken shall be completed by a multidisciplinary team. Collectively this team shouldpossess all of the necessary qualifications to address technical issues surrounding the implementation of the *undertaking*.
- Remedial project design shall strive to re-establish, maintain or enhance the natural function (both biological and physical) and appearance of the watercourse or shoreline and associated features (floodplain, valley, wetlands, beaches etc.) while recognizing and preserving existing cultural and archaeological features of significance in the project's study area.
- Remedial measures shall be designed based on a thorough understanding of the biological, physical
 and hydrologic characteristics of the watercourse or the coastal processes of the lake. Characteristics
 include *ecosystem* structures/features, functions, boundaries and thresholds. Where remedial works
 are necessary in a *riverine* situation, the solution shall be developed based upon an appropriate *river*reach or valley system. Likewise, in a shoreline situation, the entire *littoral cell* will be considered.
- During rehabilitation, provide for the re-establishment of vegetative cover within the shoreline or valley system, particularly adjacent to the watercourse (riparian zone) or shoreline (backshore). Vegetation re-establishment shall be compatible with the existing, local, or disrupted community and efforts should be made to use native species of the local *flora*.
- The design of remedial works, involving migratory corridors, shall strive to ensure preservation or enhancement of the migratory character of the feature for *flora*, *fauna* and human activity, where appropriate. This includes the valley system, watercourse and shoreline interface both for terrestrial and aquatic *fauna*.
- In identifying the objectives for the aquatic/terrestrial *environments*, the potential quality of the *ecosystem*, as well as its existing condition, shall be considered.

FIGURE 1A
PLANNING AND DESIGN PROCESS SELECTION OF A PROGRAM OPTION

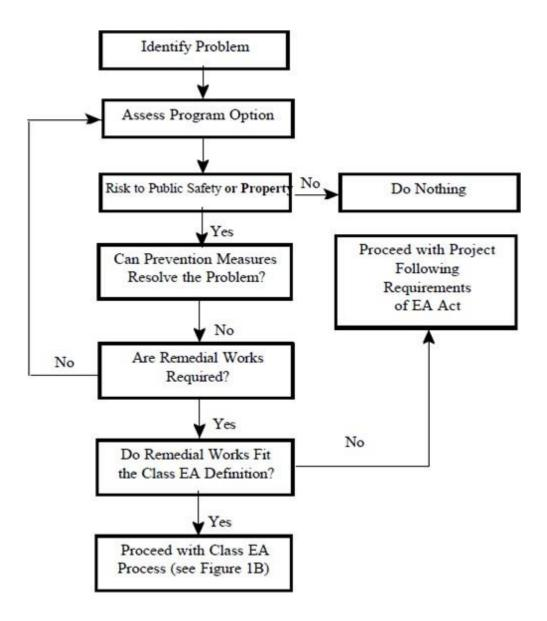
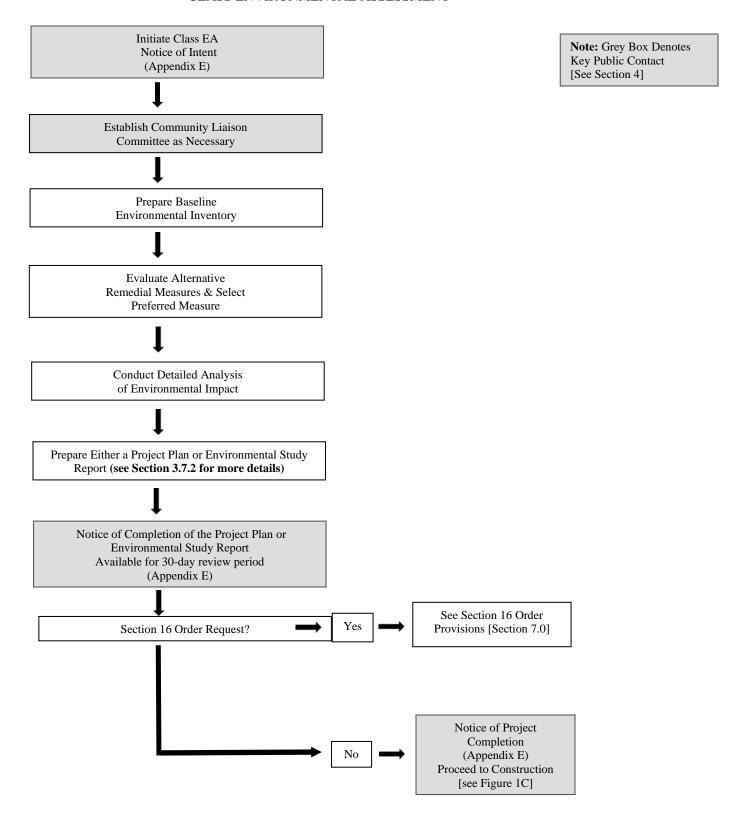


FIGURE 1B PLANNING AND DESIGN PROCESS CLASS ENVIRONMENTAL ASSESSMENT



3.4 Review of the Selection of Conservation Authority Program Options

The planning and design process for the Class EA will begin with a review of decisions made in the ConservationAuthority planning process. All steps in decision making which led to the selection of a *remedial project* as the preferred program option, as documented by the Conservation Authority, shall be reviewed by interested government agencies, individuals and members of the Community Liaison Committee (Section 4.1.5). The decision to proceed with the planning and design as a *remedial project* shall be examined. If not confirmed then the options to be considered, as shown in Figure 1A include:

- Do Nothing
- Pursue another Conservation Authority Program Option
- If a Part II.3 project, prepare a Comprehensive Environmental Assessment
- Consider applying for approval to proceed with the project under Part II.3 of the EAA

If the decision to proceed with planning a *remedial project* is confirmed then this documentation will also be included in the report of the project planning (Section 3.7.2).

3.5 <u>Preparation of a Baseline Environmental Inventory</u>

Once a determination has been made that the preferred option is a *remedial flood and erosion control project*, the planning process continues with the preparation of a baseline inventory. This inventory will provide the information needed to evaluate alternative methods of addressing the problem situation. It will also provide a baseline from which to monitor the effectiveness of the action, once taken, and the types and level of environmental impacts that resulted.

The inventory will involve the examination and documentation of:

- the flooding or *erosion* problem;
- existing site conditions including physical, biological, cultural, and socioeconomiccharacteristics;
- whether the site falls within a vulnerable area as identified in the local assessmentreport prepared under the *Clean Water Act*, 2006
- engineering/technical aspects to be considered; and,
- previous protective measures that have been implemented within the study area.

The study area will include both directly affected and indirectly affected *environments*. The directly affected *environment* includes the *environment* within the bounds of the *flood* or *erosion* control problem where remedial works would be located, the access or construction route and those properties immediately adjacent to these areas. The indirectly affected *environment* includes the *environment*, as identified in the planning and design principles, within which the proposed works are likely to have an impact (e.g., the entire *littoral cell* and associated shorelands, or *river reach*, or valley system).

Interested persons, Indigenous Communities and provincial and federal ministries or agencies with specific expertise relevant to the problem being addressed should be contacted for their input into the inventory process. Information from previous studies that have been undertaken within the study area should also be utilized.

The complexity of inventories will vary greatly from situation to situation. More detail will be necessary for complicated problems where there are design constraints due to limited access or in *environments* where there is a high degree of *ecosystem* structure and function. The required level of documentation is specified in Appendix B - Baseline Environmental Inventory. This is intended to be a starting point for the environmental assessment process. The information collected through the baseline environmental inventory will be further used in the process for the evaluation of alternative methods and selection of a preferred method, as well as preparation of a *monitoring* program.

The inventory methods and results will be documented and included in the report of the project planning (Section 3.7.2).

3.6 Evaluation of Alternative Methods For Carrying Out Remedial Project

With the baseline inventory completed, possible alternative methods of carrying out the *remedial flood and erosion control project* are to be investigated. A full range of *alternatives* should be considered including both traditional and innovative approaches. It must be demonstrated that no viable measures (see Table 1.0) have been overlooked. A summary of *undertakings* within the class and some examples of alternative methods are supplied in Table 1.0. This list shall be used as a starting point in identifying alternative methods.

The evaluation of alternative methods of carrying out the *undertaking* will include consideration of all applicable legislation, *regulations*, policies and guidelines (see listing in Appendix C), the Environmental Planning and Design Principles outlined in Section 3.3, and criteria relating to:

- *environmental effects*, considering the broad definition of *environment* contained in the *EAA*.
- the effectiveness of the method to produce the desired result,
- the technical feasibility of *undertaking* the method, and
- the associated cost.

The information obtained in completing the baseline environmental inventory will be used in this evaluation of alternative methods and expanded upon as necessary. As outlined in Section 4.0, further *consultation* with the *public*, Indigenous Communities, interest groups, and other agencies is strongly recommended.

In considering alternative methods specific consideration must be given to the advantages and disadvantages of each method. This will include an examination of the types and extent of impacts, both positive and negative, that each alternative method would likely have on each of the evaluation criteria. The "do nothing" method mustalso be considered in the analysis. The evaluation of impacts should include evaluation of both temporary impacts during construction of the *undertaking*, and permanent impacts due to operation and maintenance of the *undertaking* after construction. Table 2.0 will be used as a reference for the screening of potential effects.

As each method is examined, the net negative impact (that impact which cannot be avoided, reduced or compensated for) of carrying out the *undertaking* will be determined. This requires consideration of potential mitigation measures. The type and extent of this impact will also be specified.

When this is completed for each alternative method, a comparison of the relative advantages and disadvantages of each method will be undertaken. This will require making judgements about:

- the significance of the expected *environmental effects*;
- the degree of the effectiveness of the method;
- the extent of the technical feasibility; and,
- the magnitude of the costs.

Once these determinations are made, then a judgement must be made regarding the relative importance of the criteria given the results. A matrix or graphic approach may aid in the collection, interpretation, and presentation of this information.

To conduct a meaningful evaluation and assessment, each of the alternative methods will be examined to a level of detail necessary to enable a preferred method to be identified. The level of complexity will depend upon the scope and complexity of the site and of the alternative methods being considered.

3.7 <u>Selection of a Preferred Alternative</u>

The evaluation process must be fully documented to allow traceability of each step of the process. That is, specific criteria examined to assess the alternative methods, the types, extent and significance of net impacts onthose criteria, the weighting of the net impacts, and the decision-making approach used must therefore be thoroughly documented and included in the report of the project planning (Section 3.7.2)

If, as a result of the consideration of the evaluation criteria, the "do nothing" alternative solution or the use of other Conservation Authority or other agency programs (e.g., land acquisition) are deemed to be more acceptable *alternative solutions*, there will be no further consideration as a remedial *flood* or *erosion* control project.

3.7.1 <u>Detailed Environmental Analysis of the Preferred Alternative</u>

Once the preferred alternative method of carrying out the *undertaking* is selected, then it will be subjected to more detailed study of the net impacts likely to be associated with implementation as previously determined. A further determination can then be made regarding how the potential net negative impacts can be best dealt with at the detailed design level.

To complete this environmental analysis, the information collected in the environmental inventory phase, as well as the assessment of alternative methods, will be used and expanded upon where necessary. As outlined in Section 4.0, further *consultation* with outside agencies, the *public*, Indigenous Communities and interest groups is also strongly recommended.

In the environmental analysis, the same areas of concern (i.e., physical, biological, cultural, socioeconomic and engineering/technical) that were examined in the baseline inventory and the evaluation of alternative methods are examined in greater detail in order to confirm potential impacts, refine methods of mitigation, andidentify any unforeseen impacts. The evaluation of impacts should include evaluation of both temporary impacts during construction of the *undertaking*, and permanent impacts due to operation and maintenance of the *undertaking* after construction. Table 2.0 will be used again for the screening of potential *environmental effects* of the preferred alternative.

In many cases, it will be apparent that the *remedial flood and erosion control project* under consideration will likely have no negative impact on the evaluation criteria or will have a positive impact. For each case where there is a possibility that the remedial work will have negative impacts, this possibility will be documented. Specific measures of avoiding, reducing, or compensating for the impact are to be described in greater detail. Refer to Appendix C for examples of "mitigation required" and "legislation/approvals/information" for addressing a range of impact situations.

Interested persons and Indigenous Communities will be notified and consulted. Discussions regarding suitable means to avoid, reduce, or compensate for these impacts will be held. If it is concluded that mitigation is possible to avoid all negative impacts this and the agreed upon methods to do so will be documented.

This process will systematically identify all areas of concern. It will include documentation of all methods of mitigation required to address these concerns and outline any concerns that cannot be resolved through mitigation methods. This process will be fully documented and included in the report of the project planning (Section 3.7.2) The analysis is not complete until all identified potential negative impacts are examined and documented in this fashion. A proposed monitoring program will be outlined and it will be commensurate with the predicted environmental impacts and mitigation/enhancement documented in this analysis.

TABLE 2

 $DETAILED\ ENVIRONMENTAL\ ANALYSIS\ -\ Screening\ of\ Potential\ Effects\ as\ negative\ (-),\ neutral\ (NIL)\ or\ positive\ (+)\ and\ rating\ them\ as\ relatively\ high\ (H),\ medium\ (M),\ low\ (L)\ or\ not\ applicable\ (NA)$

relatively lingii (H), medium (W), low (L) of not applicable (IVA)	Rating of Potential Effect							
Screening Criteria	- H	- M	- L	NIL	+ L	+M	+ H	NA
Physical								
Unique Landforms								
Existing Mineral/Aggregate Resources Extraction Industries								
Earth Science - Areas of Natural and Scientific Interest (ANSI)								
Specialty Crop Areas								
Agricultural Lands or Production								
Niagara Escarpment								
Oak Ridges Moraine								
Environmentally Sensitive/Significant Areas (physical)								
Air Quality								
Agricultural Tile or Surface Drains								
Noise Levels and Vibration								
High/Storm Water Flow Regime								
Low/Base Water Flow Regime								
Existing Surface Drainage and Groundwater Seepage								
Groundwater Recharge/Discharge Zones								
Falls within a vulnerable area as defined by the <i>Clean Water Act</i> ,								
Littoral Drift								
Other Coastal Processes								
Water Quality								
Soil/Fill Quality								
Contaminated Soils/Sediments/Seeps								
Existing Transportation Routes								
Constructed Crossings (e.g., bridges, culverts)								
Geomorphology								
Other								
Biological	<u> </u>						J	
Wildlife Habitat								
Habitat Linkages or Corridors								
Significant Vegetation Communities								
Environmentally Sensitive/Significant Areas (biological)								
Fish Habitat								
Species of Concern (e.g., species at risk, vulnerable/threatened/								
endangered species, conservation priorities - either flora or fauna)								
Exotic/Alien and Invasive Species								
Wildlife/Bird Migration Patterns								
Wildlife Population								
Wetlands								
Microclimate								
Life Science ANSIs								
Unique Habitats								
Other								

DETAILED ENVIRONMENTAL ANALYSIS - Screening of Potential Effects as negative (-), neutral (NIL) or positive (+) and rating them as relatively high (H), medium (M), low (L) or not applicable (NA)

Screening Criteria Cultural Traditional Land Uses Indigenous Community or Reserve Outstanding Land Claim as identified by the Indigenous Community Transboundary Water Management Issues Riparian Uses Recreational or Tourist Uses of a Water Body and/orAdjacent Lands Recreational or Tourist Uses of Existing Shoreline Access Aesthetic or Scenic Landscapes or Views Archaeological Resources Built Heritage Resources Utility Heritage Resources Historic Canals Federal Property Heritage River System Other Socioeconomic Surrounding Neighbourhood or Community Surrounding Land Uses or Growth Pressure Existing Infrastructure, Support Services, Facilities Pedestrian Traffic Routes Property Values or Ownership Existing Tourism Operations Property/Farm Accessibility		Rating of Potential Effect							
Traditional Land Uses Indigenous Community or Reserve Outstanding Land Claim as identified by the Indigenous Community Transboundary Water Management Issues Riparian Uses Recreational or Tourist Uses of a Water Body and/orAdjacent Lands Recreational or Tourist Uses of Existing Shoreline Access Aesthetic or Scenic Landscapes or Views Archaeological Resources Built Heritage Resources Built Heritage Landscapes Historic Canals Federal Property Heritage River System Other Socioeconomic Surrounding Neighbourhood or Community Surrounding Land Uses or Growth Pressure Existing Infrastructure, Support Services, Facilities Property Values or Ownership Existing Tourism Operations	Screening Criteria	- H	- M	- L	NIL	+L	+ M	+ H	NA
Indigenous Community or Reserve Outstanding Land Claim as identified by the Indigenous Community Transboundary Water Management Issues Riparian Uses Recreational or Tourist Uses of a Water Body and/orAdjacent Lands Recreational or Tourist Uses of Existing Shoreline Access Aesthetic or Scenic Landscapes or Views Archaeological Resources Built Heritage Resources Unitural Heritage Landscapes Historic Canals Federal Property Heritage River System Other Socioeconomic Surrounding Neighbourhood or Community Surrounding Land Uses or Growth Pressure Existing Infrastructure, Support Services, Facilities Property Values or Ownership Existing Tourism Operations	Culti	ıral							
Outstanding Land Claim as identified by the Indigenous Community Transboundary Water Management Issues Riparian Uses Recreational or Tourist Uses of a Water Body and/orAdjacent Lands Recreational or Tourist Uses of Existing Shoreline Access Aesthetic or Scenic Landscapes or Views Archaeological Resources Built Heritage Resources Unitural Heritage Landscapes Historic Canals Federal Property Heritage River System Other Socioeconomic Surrounding Neighbourhood or Community Surrounding Land Uses or Growth Pressure Existing Infrastructure, Support Services, Facilities Pedestrian Traffic Routes Property Values or Ownership Existing Tourism Operations	Traditional Land Uses								
Indigenous Community Transboundary Water Management Issues Riparian Uses Recreational or Tourist Uses of a Water Body and/orAdjacent Lands Recreational or Tourist Uses of Existing Shoreline Access Aesthetic or Scenic Landscapes or Views Archaeological Resources Built Heritage Resources Cultural Heritage Landscapes Historic Canals Federal Property Heritage River System Other Socioeconomic Surrounding Neighbourhood or Community Surrounding Land Uses or Growth Pressure Existing Infrastructure, Support Services, Facilities Property Values or Ownership Existing Tourism Operations	Indigenous Community or Reserve								
Transboundary Water Management Issues Riparian Uses Recreational or Tourist Uses of a Water Body and/orAdjacent Lands Recreational or Tourist Uses of Existing Shoreline Access Aesthetic or Scenic Landscapes or Views Archaeological Resources Built Heritage Resources Cultural Heritage Landscapes Historic Canals Federal Property Heritage River System Other Socioeconomic Surrounding Neighbourhood or Community Surrounding Land Uses or Growth Pressure Existing Infrastructure, Support Services, Facilities Pedestrian Traffic Routes Property Values or Ownership Existing Tourism Operations									
Riparian Uses Recreational or Tourist Uses of a Water Body and/orAdjacent Lands Recreational or Tourist Uses of Existing Shoreline Access Aesthetic or Scenic Landscapes or Views Archaeological Resources Built Heritage Resources Cultural Heritage Landscapes Historic Canals Federal Property Heritage River System Other Socioeconomic Surrounding Neighbourhood or Community Surrounding Land Uses or Growth Pressure Existing Infrastructure, Support Services, Facilities Pedestrian Traffic Routes Property Values or Ownership Existing Tourism Operations									
Recreational or Tourist Uses of a Water Body and/orAdjacent Lands Recreational or Tourist Uses of Existing Shoreline Access Aesthetic or Scenic Landscapes or Views Archaeological Resources Built Heritage Resources Cultural Heritage Landscapes Historic Canals Federal Property Heritage River System Other Socioeconomic Surrounding Neighbourhood or Community Surrounding Land Uses or Growth Pressure Existing Infrastructure, Support Services, Facilities Pedestrian Traffic Routes Property Values or Ownership Existing Tourism Operations									
Lands Recreational or Tourist Uses of Existing Shoreline Access Aesthetic or Scenic Landscapes or Views Archaeological Resources Built Heritage Resources Cultural Heritage Landscapes Historic Canals Federal Property Heritage River System Other Socioeconomic Surrounding Neighbourhood or Community Surrounding Land Uses or Growth Pressure Existing Infrastructure, Support Services, Facilities Pedestrian Traffic Routes Property Values or Ownership Existing Tourism Operations	1								
Recreational or Tourist Uses of Existing Shoreline Access Aesthetic or Scenic Landscapes or Views Archaeological Resources Built Heritage Resources Cultural Heritage Landscapes Historic Canals Federal Property Heritage River System Other Socioeconomic Surrounding Neighbourhood or Community Surrounding Land Uses or Growth Pressure Existing Infrastructure, Support Services, Facilities Pedestrian Traffic Routes Property Values or Ownership Existing Tourism Operations									
Aesthetic or Scenic Landscapes or Views Archaeological Resources Built Heritage Resources Cultural Heritage Landscapes Historic Canals Federal Property Heritage River System Other Socioeconomic Surrounding Neighbourhood or Community Surrounding Land Uses or Growth Pressure Existing Infrastructure, Support Services, Facilities Pedestrian Traffic Routes Property Values or Ownership Existing Tourism Operations									
Archaeological Resources Built Heritage Resources Cultural Heritage Landscapes Historic Canals Federal Property Heritage River System Other Socioeconomic Surrounding Neighbourhood or Community Surrounding Land Uses or Growth Pressure Existing Infrastructure, Support Services, Facilities Pedestrian Traffic Routes Property Values or Ownership Existing Tourism Operations									
Built Heritage Resources Cultural Heritage Landscapes Historic Canals Federal Property Heritage River System Other Socioeconomic Surrounding Neighbourhood or Community Surrounding Land Uses or Growth Pressure Existing Infrastructure, Support Services, Facilities Pedestrian Traffic Routes Property Values or Ownership Existing Tourism Operations									
Historic Canals Federal Property Heritage River System Other Socioeconomic Surrounding Neighbourhood or Community Surrounding Land Uses or Growth Pressure Existing Infrastructure, Support Services, Facilities Pedestrian Traffic Routes Property Values or Ownership Existing Tourism Operations	Built Heritage Resources								
Federal Property Heritage River System Other Socioeconomic Surrounding Neighbourhood or Community Surrounding Land Uses or Growth Pressure Existing Infrastructure, Support Services, Facilities Pedestrian Traffic Routes Property Values or Ownership Existing Tourism Operations	Cultural Heritage Landscapes								
Heritage River System Other Socioeconomic Surrounding Neighbourhood or Community Surrounding Land Uses or Growth Pressure Existing Infrastructure, Support Services, Facilities Pedestrian Traffic Routes Property Values or Ownership Existing Tourism Operations									
Other Socioeconomic Surrounding Neighbourhood or Community Surrounding Land Uses or Growth Pressure Existing Infrastructure, Support Services, Facilities Pedestrian Traffic Routes Property Values or Ownership Existing Tourism Operations									
Surrounding Neighbourhood or Community Surrounding Land Uses or Growth Pressure Existing Infrastructure, Support Services, Facilities Pedestrian Traffic Routes Property Values or Ownership Existing Tourism Operations	Heritage River System								
Surrounding Neighbourhood or Community Surrounding Land Uses or Growth Pressure Existing Infrastructure, Support Services, Facilities Pedestrian Traffic Routes Property Values or Ownership Existing Tourism Operations	Other								
Surrounding Land Uses or Growth Pressure Existing Infrastructure, Support Services, Facilities Pedestrian Traffic Routes Property Values or Ownership Existing Tourism Operations	Socioeco	onomic							
Existing Infrastructure, Support Services, Facilities Pedestrian Traffic Routes Property Values or Ownership Existing Tourism Operations	Surrounding Neighbourhood or Community								
Pedestrian Traffic Routes Property Values or Ownership Existing Tourism Operations	Surrounding Land Uses or Growth Pressure								
Pedestrian Traffic Routes Property Values or Ownership Existing Tourism Operations	Existing Infrastructure, Support Services, Facilities								
Existing Tourism Operations									
Existing Tourism Operations	Property Values or Ownership								
Other									
Engineering/Technical									
Rate of Erosion in Ecosystem									
Sediment Deposition Zones in Ecosystem	V								
Flood Risk in Ecosystem									
Slope Stability									
Existing Structures									
Hazardous Lands									
Hazardous Sites									
Other									

For any component where there is deemed a potential negative effect, describe in detail the cause, the degree of effect and measures to be taken to eliminate or reduce impact.

Note: See Appendix C for further information

3.7.2 <u>Selection of Documentation Level</u>

The detailed environmental analysis of the preferred alternative must lead to one of four possible conclusions,

either:

- 1. It is apparent that all concerns of the Conservation Authority and reviewers can be addressed, that is, all possible negative impacts can be avoided, mitigated or compensated for satisfactorily. Those consulted by the Conservation Authority during the environmental analysis concur with these findings and conclusions. (This is most likely to be the case for *flood* and *erosion* problems of a relatively limited scale/scope in non-sensitive *environments*.) or,
- 2. It is uncertain whether concerns regarding impacts can be resolved without further study or it is determined that negative impacts will occur that cannot be mitigated and consideration must be given to the trade-offs associated with the impact and the carrying out of a remedial work. (This is likely to be the case for more complex flooding and *erosion* problems or problems occurring in *environments* with a high degree of *ecosystem* structure and function or which are in some way sensitive to human intervention.) or,
- 3. It is determined that there are likely to be negative impacts which were not foreseen and cannot be mitigated, and concerns on the part of interested individuals, groups and agencies will be difficult to resolve without intensive study, and a more rigorous planning process should be applied, or
- 4. It is determined that the negative impacts of a *remedial flood and erosion control project* are of a magnitude that further consideration as a *remedial project* will cease.

Each of the above conclusions will require a different documentation process to be followed.

3.7.2.1 Project Plan (Conclusion 1 of the Environmental Analysis).

A Project Plan is prepared for remedial works for which it has been demonstrated that there are no negative impacts or outstanding concerns held by the Conservation Authority or reviewers. The file that has been established for inclusion in this report of the project planning will include documentation relating to:

- the situation or problem to be addressed including the causes of the problem (identifying, where possible, if the problem is the result of post-1992 development), the history of the problem (identifying if the problem is affecting pre or post 1992 development) and the level of *risk*;
- the *alternatives* considered and the justification for remedial work;
- the baseline environmental inventory;
- the review and assessment of alternative methods of carrying out remedial work;
- the rationale underlying the selection of the preferred alternative method of carrying out theremedial work;
- the identification of potential impacts;
- *interested persons*, Indigenous communities and agencies consulted;
- issues and concerns that have been raised;
- the identification of methods for avoiding or mitigating negative impacts;
- information on construction timing and what construction guidelines will be used; and
- proposed effects monitoring.

This information, together with a written description of initiatives for enhancement, shall be brought together in a Project Plan (PP) (Sample format is provided in Appendix D). A Notice of Completion shall be sent to *interested persons*, Indigenous Communities, and all other parties (i.e., government agencies) indicating that the PP is available for review and that there is an opportunity to submit a *Section 16 Order*.

This PP shall be filed and made available at the Conservation Authority office and other suitable locations such as the local Municipal Office or Public Library, for a 30-day comment period following the posting of the Notice of Completion. If, for unforeseen reasons, a concern is raised in this review that cannot be resolved

through *consultation*, or negotiation, the Conservation Authority shall consider preparation of an Environmental Study Report (ESR) for the project. Alternatively, a person may request that the Minister issue a *Section 16 Order* declaring that the *undertaking* is a Part II.3 project (and thus requiring that a *proponent* comply with Part II.3 of the *EAA* before proceeding) or imposing conditions in addition to those in the Class EA, if the order may prevent, mitigate or remedy adverse impacts to constitutionally protected Aboriginal and treaty rights. (see Section 7).

If no concerns are raised during the 30 day comment period, and subject to any *Section 16 Order* request, *Section 16 Order* or Director's *Notice of Proposed Order*, the proponent is authorized to proceed under the *EAA* with the project 30 days (or such other period of time as may be prescribed by the regulations) following the expiry of the public comment period, as it may be extended. A proponent may proceed earlier if the Minister issues an order under ss. 15.1.1 (5.1) of the *EAA* that shortens this 30-day period or renders it inapplicable. Notification of Project Completion, informing that the Class EA process has been completed, shall be sent to all parties who have expressed an interest in the *remedial flood or erosion control project* and to the CO office (see sample in Appendix E). Within 30 days of the "Notice of Project Completion", the "Proponent Conservation Authority Evaluation Form: Part A" (Appendix F) will be completed and submitted to CO.

If the proponent proceeds with the project, it must do so in accordance with the PP.

3.7.2.2 Environmental Study Report (Conclusion 2 of the Environmental Analysis)

An ESR will be prepared for projects for which it has been demonstrated that negative impacts will occur, and tradeoffs must be made, in choosing among alternative methods of carrying out the proposed remedial flood or erosion control project. An ESR may also be prepared in response to concerns that arise in the preparation and/or review of a PP.

The content of the ESR will include:

- (a) a description of the purpose of the project;
- (b) a description of and a statement of the rationale for,
 - (i) the project,
 - (ii) the alternative methods of carrying out the project, and
 - (iii) the alternatives to the project;
- (c) a description of,
 - (i) the *environment* that will be affected or that might reasonably be expected to be affected, directly or indirectly,
 - (ii) the effects that will be caused or that might reasonably be expected to be caused to the *environment*, and
 - (iii) the actions necessary or that may reasonably be expected to be necessary to prevent, change, mitigate or remedy the effects upon or the effects that might reasonably be expected upon the *environment*, by the project, the alternative methods of carrying out the project and the alternatives to the project;
- (d) an evaluation of the advantages and disadvantages to the *environment* of the project, the alternative methods of carrying out the project and the *alternatives* to the project; and
- (e) a description of any consultation about the project by the proponent and the results of the consultation.

The file documented for inclusion in this report on the project planning will be the source of the required information for the ESR. It shall include the same documentation as for a PP and also information relating to options for dealing with unresolved concerns (See sample format in Appendix G). The major issue to be decided in determining whether to proceed with the proposed *undertaking* is whether the net impact is acceptable giventhe merits of the project. Thus, the ESR will document the decision-making process and the value judgements made in selecting a preferred course of action. Criteria used in resolving this issue should be made explicit and developed proactively with concerned individuals, groups and agencies.

In this regard, a second mandatory notice, referred to as the Notice of Completion, will be given, stating that an ESR has been prepared for the project and filed at the Conservation Authority office, and other suitable locations such as the local Municipal Office or the Public Library. This notification process is further outlined in Section 4.0. Following this filing of the ESR and issuance of the Notice of Completion, a comment period of 30 days will be provided to the public, stakeholders and Indigenous Communities to review and provide comments. If concerns raised in this review cannot be resolved through *consultation*, negotiation, or revisions to the ESR, the Conservation Authority may consider applying for approval under Part II.3 of the *EAA*, which if done would make the project subject to the requirements of Part II.3 of the *EAA*, including preparation of a comprehensive environmental assessment. Alternatively, any party may make a request to the *Minister* for a *Section 16 Order* to declare the project a Part II.3 project (and thus requiring that a *proponent* comply with Part II.3 of the *EAA* before proceeding) or to impose conditions in addition to those in the Class EA (see Section 7), if the order may prevent, mitigate or remedy adverse impacts to constitutionally protected Aboriginal and treaty rights.

If concerns are resolved through the preparation and review of the ESR, and subject to any *Section 16 Order* request, *Section 16 Order* or Director's *Notice of Proposed Order*, the proponent is authorized to proceed under the *EAA* with the project 30 days (or such other period of time as may be prescribed by the regulations) following the expiry of the comment period provided for in the Notice of Completion, as such period may be extended. A proponent may proceed earlier if the Minister issues an order under ss. 15.1.1 (5.1) of the EAA that shortens this 30-day period or renders it inapplicable. Notification that the project is authorized to proceed under the *EAA* shall be sent to all parties who have expressed an interest in the remedial work and to the CO office (see sample in Appendix E). Within 30 days of the "Notice of Project Completion", the "Proponent Conservation Authority Evaluation Form: Part A" (Appendix F) will be completed and submitted to CO.

If the proponent proceeds with the project, it must do so in accordance with the ESR.

3.7.2.3 Comprehensive Environmental Assessment (Conclusion 3 of the Environmental Analysis).

A Comprehensive Environmental Assessment (previously referred to as Individual EA) is prepared for large scale, complex projects with the potential for significant environmental effects. This is the highest level of assessment and involves a two-step process: the terms of reference (the work plan for the environmental assessment), and the environmental assessment. Both comprise the application for approval to proceed with a Part II.3 project under the *EAA*. It should be noted that a Comprehensive EA would be required if: 1) the project is designated by the regulations under the *EAA* as a project to which Part II.3 of the *EAA* applies; or, 2) the Conservation Authority applies to the Minister under Part II.3 of the *EAA* for approval to proceed with a project to which the Class EA applies; or 3) an order is made under s. 16 of the *EAA* declaring that a project to which the Class EA applies is a Part II.3 project.

In such cases, the procedures set out in this Class EA do not apply. Instead, the Conservation Authority shall adhere to the procedures and the information requirements set out in the *EAA* and its regulations for approval of a Part II.3 project, including preparation of a comprehensive EA. Conservation Authorities considering applying for approval to proceed under Part II.3 and preparing a comprehensive EA should contact the Environmental Assessment Branch (EAB) of the MECP for information respecting the requirements of the

EAA before initiating a planning process.

3.7.2.4 Reconsideration of Remedial Flood and Erosion Control Project (Conclusion 4 of the Environmental Analysis)

In circumstances where it is determined that the negative impacts of a *remedial flood and erosion control project* are of a magnitude that were unforeseen, and other Conservation Authority Programs such as land acquisition are deemed more appropriate, further consideration as a *remedial flood and erosion control project* will cease, and other options will be explored.

3.8 Addenda to Environmental Study Reports and Project Plans

Comments raised in the 30-day *public/agency* review of an ESR or a PP, or the passage of time, or a change in the environmental setting, or other unforeseen circumstances, may necessitate a change to the proposed *undertaking*. In such circumstances, where it is determined by a Conservation Authority in *consultation* with the *undertaking*'s Community Liaison Committee and affected parties that the change is significant, an addendum to the ESR or PP shall be prepared by the Conservation Authority. During this time, no work will be undertaken which might adversely affect that part of the project being addressed by the proposed addendum. Where it is determined that the change is significant enough, in *consultation* with all who expressed an interest in the project, then a Conservation Authority may volunteer to prepare a new PP or a new ESR rather than an addendum.

The addendum shall describe the circumstances necessitating the change, the environmental implications of the change and what mitigation methods will be employed to mitigate negative *environmental effects* of the change. The addendum shall be issued with the ESR or the PP and a Notice of Addendum (see Appendix E) shall be issued in the same manner as the Notice of Completion for the ESR or PP of the *undertaking*.

A period of 30 days following the issuance of a Notice of Addendum shall be provided by the *proponent* for *public*, Indigenous Community and agency review of the addendum. If a significant change to the project is proposed, the Notice of Addendum shall include a statement regarding the ability to request a *Section 16 Order* on the proposed change(s) (see Section 7.0). Subject to any *Section 16 Order* request, *Section 16 Order* or Director's *Notice of Proposed Order*, the proponent is authorized to proceed under the *EAA* with the change 30 days (or such other period of time as may be prescribed by the regulations) following the expiry of the comment period provided for in the Notice of Addendum, as such period may be extended. A proponent may proceed earlier if the Minister issues an order under ss. 15.1.1 (5.1) of the *EAA* that shortens this 30-day period or renders it inapplicable.

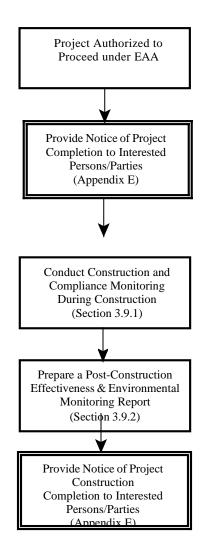
If the proponent proceeds with the significant change, it must do so in accordance with the Addendum.

When the proposed change is in response to an emergency situation during construction of the *undertaking* or where a delay in the implementation of the change would result in detrimental *environmental effects*, the change would be implemented without delay and affected parties would be contacted. An addendum would subsequently be prepared for significant changes to the *undertaking*.

3.9 <u>Effects Monitoring</u>

Monitoring is an integral part of any remedial flood and erosion control project. It will be a part of the implementation of all projects to which this Class EA applies, regardless of the kind of report prepared. While it is recognized that effects monitoring must be individually tailored to the specific flood or erosion control project, the following sections outline general monitoring requirements.

FIGURE 1C PLANNING AND DESIGN PROCESS CONSTRUCTION AND MONITORING



NOTE: Double Box Denotes Key Public Contact (see Section 4)

3.9.1 Construction Monitoring and Requirements for Follow-up

This form of effects *monitoring* includes general construction supervision as performed by staff of the Conservation Authority, or agents thereof. This is completed to ensure methods identified for addressing concerns and environmental enhancement are carried out as planned, and that any problems which may arise during construction are addressed properly.

Supervision of project construction shall be under the direction of the Conservation Authority site supervisor and ultimately is the responsibility of senior staff of the Conservation Authority. Responsibility includes ensuring adherence to the approved design and *monitoring* requirements documented in the detailed environmental analysis of the preferred alternative (Section 3.7.1), as well as any conditions requiring *monitoring* that are imposed on a project as part of a Minister's order under subsection 16 (3) of the *EAA* (Section 7.0). Where the work is not directly undertaken by staff, and construction contracts are awarded, provisions will be included in the contract stipulating adherence to the approved design and *monitoring* requirements. All construction activities proceeding under this Class EA will be conducted in accordance with the guidelines, policies, *regulations*, and statutes listed in Appendix C.

Senior staff and the site supervisor will be responsible for ensuring that every effort is made to safeguard the terrestrial and aquatic *environments*. If *monitoring* identifies any deficiencies in the installation of the designed measures, prompt actions must be taken to ensure that they function effectively to prevent any potential adverse impacts to the *environment*. Senior staff and the site supervisor will be responsible for ensuring that procedures are followed which will include, but are not limited to the following:

- inspections to ensure that the necessary measures for addressing concerns are properly in place (e.g., fencing of sensitive features, location of access routes and stream crossing, etc.);
- meetings with project construction staff to ensure that all staff involved understand why and how environmental features are to be protected;
- providing direction when unanticipated circumstances arise, and to ensure no adverse impacts to the receiving *environment*;
- · rectifying deficiencies promptly and as necessary;
- approving each phase of project construction prior to proceeding with the next phase;
- making additional recommendations as the project proceeds.

Concerned agencies and individuals may be invited to visit construction sites to gain a better understanding of the construction process and to make their own assessment of the construction impacts of these *undertakings*. Please note that visits must be scheduled in advance to ensure full compliance with all safety requirements under the *Occupational Health and Safety Act*.

3.9.2 Post Construction Monitoring

For each project implemented under this Class EA, a Post Construction Monitoring Report will be prepared by the Conservation Authority within one year of project construction unless the project's *monitoring* program specifies otherwise. Notification that the project is completed shall be sent to *interested persons*, *Indigenous Communities* and all other parties who have expressed an interest in the remedial work and to CO (see sample "Notice of Project Construction Completion" in Appendix E). In addition to the notice, a copy of the Post Construction Monitoring Report shall be sent to *interested persons*, *Indigenous Communities* or government reviewers who expressed a concern during the planning and design process of the project. Within 30 days of the date on the "Notice of Project Construction Completion", the "Proponent Conservation Authority Evaluation Form: Part B" (see Appendix F) will be completed and submitted to CO.

This form of effects *monitoring* includes post construction inventories and studies which will be used to evaluate the success of the project for its intended purpose, as well as the success of mitigative techniques

and enhancement features incorporated in the project. The level of detail in the Post Construction Monitoring Report will be commensurate with the predicted environmental impacts and mitigation/enhancement documented in the detailed environmental analysis of the preferred alternative (Section 3.7.1). It will report on the *monitoring* program outlined in the approved PP or approved ESR.

Thus, the Post Construction Monitoring Report will include, as appropriate:

- an assessment of the effectiveness of the *undertaking* in achieving its desired goals;
- documentation of follow-up maintenance as necessary;
- a summary of the baseline inventory for the site with reference to applicable factors where impacts were anticipated and identified in Table 2: Detailed Environmental Analysis;
- documentation of changes in baseline site conditions, including a photographic record, identifying
 positive and negative changes and any changes that can be attributed to the remedial work itself as
 opposed to natural processes or other "causes";
- measures that have been or will be taken to address these impacts; and,
- a schedule for ongoing *monitoring* (e.g., annual site inspections).

The Conservation Authority is encouraged to transfer new knowledge obtained through the Post Construction Effects Monitoring Reports to all Conservation Authorities (see Section 10.0 and Section11.0).

4.0 OPPORTUNITIES/PROVISIONS FOR INVOLVEMENT

The planning and design process, as outlined in the previous section, has been developed to provide avenues through which *interested persons*, *Indigenous Communities*, and federal and provincial government agencies can participate. The purpose of this section is to outline the opportunities and provisions for participation for *interested persons*, government agencies and *Indigenous Communities* throughout the Class EA process for *remedial flood and erosion control projects*. The notice provisions and some of the opportunities/provisions for involvement are highlighted in Figures 1B and 1C, as included in the previous section. For more detailed descriptions of *consultation* methods and techniques, reference can be made to MECP's Code of Practice for Consultation in Ontario's Environmental Assessment Process.

Conservation Authorities, by their nature, are fully accountable to the *public*. Members of the Authorities are elected or appointed by the member municipalities and all Conservation Authority Board meetings are open to the *public*. Therefore, any person or interest group can, at any time, provide input to and seek information from their local member, Conservation Authority staff, or by attending a meeting of their local Conservation Authority.

4.1 Opportunities for Participation

In carrying out their duties as planners and designers of *remedial flood and erosion control projects*, Conservation Authority staff can benefit from the participation of individual citizens, non-governmental groups and associations, and other government agencies. This Class EA offers several opportunities for participation, each reflecting different levels of intensity or *commitment* of time and energy on the part of the *public*. They include opportunities to participate as a member of the general *public*, as a member of the Conservation Authority contact group, and as a member of a Community Liaison Committee. As good practice, Conservation Authorities should obtain input and advice from the MECP Regional *Environmental Assessment Coordinator* early in the process for identification of *Indigenous Communities*, *interested persons* and government agencies. This would minimize the possibility of persons coming in at the end of a process and raising concerns or objecting to the outcomes of the process and reduce the potential for a *Section 16 Order*.

4.1.1 <u>Indigenous Communities</u>

Proponents proceeding pursuant to the Class EA shall invite interested or potentially affected Indigenous Communities to participate in the planning and design of *remedial flood and erosion control projects*. Proponents are required to contact the Ministry as early as possible to request a list of Indigenous Communities for consultation. Projects proceeding pursuant to the Class EA may have the potential to impact such things as Indigenous harvesting activities, or archaeological resources.

Indigenous Communities often have a range of views and experience to contribute to a project. Engagement may take on different forms in each community, depending on both the scope of the project and the interests of the community. Indigenous engagement is intended to provide Indigenous Communities with an opportunity to receive information about and have input to the project proposal and, equally to allow the *proponent* to identify and consider the concerns and issues of those communities.

Interest-Based Consultation

Proponents subject to the *EAA* are required to consult with interested *Indigenous Communities* in addition to *consultation* with other *interested persons*. Special effort may be required to ensure that Indigenous Communities are made aware of the project and are afforded an opportunity to provide comments. Interest-based *Consultation* allows *Indigenous Communities* to raise concerns that are outside of those that are Aboriginal or treaty rights-based and generally follows the notification and *consultation* process that is outlined throughout this Class EA for *interested persons*.

Proponents are required to contact the appropriate MECP regional office as early as possible in the Class EA process for assistance in determining whichIndigenous Communities may have an interest in activities being undertaken in the geographical area of their project.

Rights-Based Consultation

Proponents should also be aware that projects could have the potential to adversely affect established or asserted Aboriginal or treaty rights as recognized and affirmed in section 35 in the *Constitution Act, 1982*. In such cases, the Crown may have a constitutional duty to consult, and where appropriate accommodate, the relevant Indigenous Communities.

If there is a potential to adversely impact Aboriginal or treaty rights, accommodation may be required. Accommodation is an outcome of consultation and includes any mechanism used to avoid, minimize or mitigateadverse impacts to Aboriginal or treaty rights and traditional uses. Solutions could include adjustments in the timing or geographic location of the proposed activity; accommodation does not necessarily require the provision of financial compensation.

If the *proponent* is uncertain as to whether or not the Crown's duty to consult could arise, or if it appears that there may be a duty to consult, the *proponent* must contact the appropriate MECP regional office early in the project planning process and provide a description of the project's characteristics and location. In addition, the *proponent* must contact the MECP if at any time during the Class EA process an Indigenous Community asserts that the project could adversely affect its Aboriginal or treaty rights, or that there has not been adequate consultation. The MECP will provide direction to the *proponent* as necessary.

Procedural Aspects of Consultation

When the duty to consult is triggered for a project, the Crown is responsible for ensuring that the duty has been met. However, the Crown may delegate the day-to-day, procedural aspects of consultation to *proponents*. Proponents, by virtue of their knowledge and participation in project activities, have an important and direct role in the consultation process.

Under this Class EA, the Crown is delegating the procedural aspects of rights-based consultation to proponents. The Crown will have an oversight role as the consultation process unfolds but will be relying on

the steps undertaken and information obtained by the *proponent* to ensure adequate consultation and accommodation has taken place for any duty to consult that arises from a project.

The responsibilities of the *proponent* for the procedural aspects of consultation may include: providing notice and information about the project to Indigenous Communities, with sufficient detail and at a stage in the process that allows the communities to prepare their views on the project and, if appropriate, for changes to be made to the project. This can include:

Providing Information

- accurate, complete and plain language information including a detailed description of the nature and scope of the project maps of the project location and any other affected area(s);
- information about the potential negative effects of the project on the *environment*, including their severity, geographic scope and likely duration. This can include, but is not limited to, effects on ecologically sensitive areas, water bodies, *wetlands*, forests or *habitat* of species at risk and *habitat* corridors;
- a description of other provincial or federal approvals that may be required for the project to proceed;
- whether the project is on privately owned or Crown controlled land;
- any information the *proponent* may have on the potential effects of the project, including particularly any likely adverse impacts on established or asserted Aboriginal or treaty rights (e.g., hunting, fishing, trappingand the harvesting of wild plants) or on sites of cultural significance (e.g., burial grounds, archaeological sites);
- identification of any mechanisms that will be applied to avoid, minimize or mitigate potential adverse impacts;
- identification of a requested timeline for response from the community and the anticipated timeline for the project following each notification;
- an indication of the *proponent's* availability to discuss the process and provide further information about the project;
- the *proponent's* contact information; and,
- any additional information that might be helpful to the community;

Requesting Information

- a written request asking the Indigenous Community to provide in writing or through a face-to-face meeting:
 - any information available to them that should be considered when preparing the project documentation;
 - o any information the community may have about any potential adverse impacts on their Aboriginal ortreaty rights; and,
 - o any suggested measures for avoiding, minimizing or mitigating potential adverse impacts;

- following up, as necessary, with Indigenous Communities to ensure they received project notices and information and are aware of the opportunity to comment, raise questions or concerns and identify potential adverse impacts on their established or asserted rights;
- considering and responding to comments and concerns raised by Indigenous Communities and answering questions about the project and its potential impacts on Aboriginal or treaty rights;
- as appropriate, discussing and implementing changes to the project in response to concerns raised by Indigenous Communities. This could include modifying the project to avoid or minimize an impact on an Aboriginal or treaty right (e.g., altering the season when construction will occur to avoid interference with mating or migratory patterns of *wildlife*); and,
- informing Indigenous Communities about how their concerns were taken into consideration and whether the project proposal was altered in response.

Addressing Capacity

Proponents should recognize that many communities have capacity challenges that can hinder participation in consultation. In addition to taking the actions outlined above, *proponents* may assist Indigenous Communities in their capacity needs on a case-by case basis. The *proponent* should seek guidance from theMECP if the *proponent* is unsure about how to deal with a capacity concern raised by an Indigenous Community.

If the *proponent* is unclear about the nature of a concern raised by an Indigenous Community during the course of consultation, the *proponent* should seek clarification and further details from the community, provide opportunities to listen to community concerns and discuss options, and clarify any issues that fall outside the scope of the consultation process. These steps should be taken to ensure that the consultation process is meaningful and that concerns are heard and, where possible, addressed.

The *proponent* should also seek guidance from the appropriate *MECP* regional office at any time during the Class EA consultation process, and should contact the *MECP* if the *proponent* is unsure about how to deal with a concern raised by an Indigenous Community, particularly if the concern relates to a potential adverse impact on established or asserted Aboriginal or treaty rights.

The consultation process must maintain sufficient flexibility to respond to new information, and the *proponent* should make all reasonable efforts to build positive relationships with all Indigenous Communities potentially affected by the project. If a community is unresponsive to efforts to notify and consult, the *proponent* should nonetheless make attempts to update the community on the progress of the project under the Class EA.

If *MECP* considers that there are outstanding issues related to consultation, *MECP* may directly undertake additional consultation with Indigenous Communities. *MECP* reserves the right to provide further instructions to a *proponent* or add communities throughout the Class EA consultation process.

Consultation Record

It is important to ensure that all consultation activities undertaken with Indigenous Communities are fully documented. This includes all attempts to notify or consult the community, all interactions with and feedback from the community, and all efforts to respond to community concerns.

Where the duty to consult is triggered for a project, *MECP* requires a complete consultation record in order to assess whether Indigenous consultation and any necessary accommodation is sufficient for the project to proceed.

Further, as part of its oversight role, *MECP* may, at any time during the Class EA process, request records from the *proponent* relating to consultations with Indigenous Communities. Records provided to the *MECP* willbe subject to the *Freedom of Information and Protection of Privacy Act*.

The consultation record should include, but not be limited to, the following:

- a list of the identified Indigenous Communities contacted;
- evidence that notices and project information were distributed to, and received by, the Indigenous Communities (via courier slips, follow up phone calls, etc.). Where a community has been nonresponsive to multiple efforts to contact the community, a record of such multiple attempts and the responses or lack thereof;
- a written summary of consultations with Indigenous Communities and appended documentation such
 as copies of notices, any meeting summaries or notes including where the meeting took place and who
 attended, and any other correspondence (e.g., letters and electronic communications sent and received,
 dates and records of all phone calls);
- responses and information provided by Indigenous Communities during the consultation process. This includes information on Aboriginal or treaty rights, traditional lands, claims, or cultural heritage features and information on potential adverse impacts on such Aboriginal or treaty rights and measures for avoiding, minimizing or mitigating potential adverse impacts to those rights; and,
- a summary of the rights/concerns, and potential adverse impacts on Aboriginal or treaty rights or on sitesof cultural significance (e.g., burial grounds, archaeological sites), identified by Indigenous Communities; how comments or concerns were considered or addressed; and any changes to the project as a result of *consultation*, such as:
 - changing the project scope or design;
 - changing the timing of proposed activities;
 - o minimizing or altering the site footprint or location of the proposed activity;
 - o avoiding the Indigenous interest,
 - o environmental *monitoring*; and,
 - o other mitigation strategies.

<u>Indigenous Traditional Knowledge</u>

Indigenous Communities may share Traditional Knowledge with *proponents*. In general, Traditional Knowledge refers to Indigenous knowledge systems that have been developed and maintained over time. Traditional Knowledge, as well as community views and desires regarding the use of Indigenous Traditional Knowledge, will be treated with respect by *proponents*. If a community decides to share its Traditional Knowledge with a *proponent*, they should be informed that any portion of that knowledge that forms part of project documents and is submitted to the MECP will be subject to the *Freedom of Information and Protection of Privacy Act*.

4.1.2 Public Participation

The general *public* shall be invited to participate in the planning and design of *remedial flood and erosion* control projects by notices placed in local newspapers, in accordance with the notification procedures setout

4.1.3 Interested Persons

Interested persons may participate by:

- reviewing copies of reports and documents produced by the Conservation Authority in compliance with the planning requirements of this Class EA;
- providing oral and/or written comment to Conservation Authority staff;
- attending information sessions to obtain a better understanding of the proposal for aremedial work and to have questions answered;
- · meeting with Conservation Authority staff to discuss concerns;
- having their names added to the project mailing list to be directly notified of future updates to the *undertaking* and, in so doing, become a member of the Conservation Authority contact group (Section 4.1.4) for the project; and
- requesting to be a member of the Community Liaison Committee (Section 4.1.5).

Responsibilities of Interested Persons

When a project is being planned and developed under a Class EA, *interested persons* are responsible for:

- Identifying environmental issues related to the *Class Environmental Assessment Project* to the *proponent* as soon as possible in the planning process;
- Participating in discussions with the *proponent* to address concerns.
- Focusing on matters relating to the Class EA process and the proposed project: for example, potential effects of the project, appropriate notification, the nature of the *public consultation* process, mitigationmeasures and design features; and
- Suggesting modifications to the specific project or environmental assessment documentation that may
 address concerns, for example, changing the orientation of the project on the site, screening to
 minimizevisual impact, or changing the location of site access.

4.1.4 Conservation Authority Contact Group Participation

Members of the Conservation Authority's contact group are defined as *interested persons*. This group can include individuals or representatives from local government agencies, *public* organizations, naturalist groups, fish and game clubs, boating federations, ratepayers associations, municipal Local Architectural Conservation Advisory Committees, or Ecological and Environmental Advisory Committees, Remedial Action Plans, business interests, agricultural organizations, heritage organizations etc. This group should include any relevant agencies identified through Section 3.6 "Evaluation of Alternative Methods for Carrying out *Remedial Projects*" since the evaluation includes consideration of applicable legislation, *regulations*, policies and guidelines.

Individuals from this contact group list shall be invited to participate in the planning, design and evaluation of *remedial flood and erosion control projects* by direct mailing of notices according to the notification procedures outlined in Section 4.2. As well, Conservation Authorities will make direct contact with the most directly affected members of the *public* (e.g., neighbouring landowners).

Members of the contact group may participate by:

- reviewing copies of reports and documents produced by the Conservation Authority inmeeting the planning requirements of this Class EA;
- helping to disseminate information about the Conservation Authority's remedial work planning anddesign efforts to other members of their group;

- providing oral and/or written comment to Conservation Authority staff;
- attending information sessions to obtain a better understanding of the proposal for aremedial work and to have questions answered;
- · meeting with Conservation Authority staff to discuss concerns;
- sharing knowledge and information they may have relating to the *flood* and/or *erosion* problem, the *environment* concerned, potential impacts, possible impact prevention and mitigation measures, and possible environmental enhancement methods; and,
- requesting to be a member of the Community Liaison Committee.

4.1.5 Community Liaison Committee Participation

In an effort to facilitate more on-going *public* involvement at the project level, the Conservation Authority shall, based on its contact group mailing list and expressions of interest from *interested persons*, Indigenous Communities or agencies, establish a Community Liaison Committee to assist the Conservation Authority by obtaining additional *public* input concerning the planning and design process of an individual *flood* and/or *erosion* control project, and to review information and provide input to the Conservation Authority throughout the process. The Conservation Authority shall strive to ensure that the membership of the Community Liaison Committee is representative of all views respecting a proposed *remedial flood and erosion control project*.

As noted in Section 4.2, a Community Liaison Committee shall be established, on a project-by-project basis, once it has been determined that a remedial *flood* and *erosion* control work of some kind is necessary to deal with a specific *flood* and/or *erosion* situation and the *public* have been notified of the intent to undertake a *remedial flood* and *erosion* control project. The Committee may assist with more than one remedial *flood* and *erosion* work project but shall normally remain in place only as long as the Class EA planning and design process is being implemented. Once the Class EA process is complete or if a decision is made not to proceed with the project, the Committee will normally be disbanded. The Conservation Authority may decide to maintain the Community Liaison Committee for a period during the post-construction phase, when *monitoring* is being undertaken, or to draw upon the Committee's assistance in the preparation of a Comprehensive Environmental Assessment.

Participation in a Community Liaison Committee is the most intensive form of *public* involvement. Involvement would demand more of a *commitment* of time and energy from its members, than either the contact group or general *public* participation.

In certain circumstances there may not be substantial *public* interest in a proposed *undertaking*. In such circumstances, the structure and composition of the Community Liaison Committee may be less formal, based on the discretion of the Conservation Authority and the *interested persons*. Where no parties have expressed an interest in a proposed *undertaking* following the *publication/mailing* of a Notice of Intent, the Conservation Authority may plan its *undertaking* without creating a Community Liaison Committee.

As the name implies, the function of the Community Liaison Committee, in the Class EA process, will beto assist the Conservation Authority to reach out and maintain contact with *interested persons*, and Indigenous Communities. The Community Liaison Committee will provide direct input to the process. At the end of the process the entire committee will have been exposed to the entire process, will have understood how decisions have been reached and will have had their questions answered during the process.

To fulfill its function, the Community Liaison Committee will:

- identify items of *public* concern with regard to the impact and design of proposed remedial *flood* and *erosion* control reduction *alternatives*;
- provide direct input on these concerns to the Conservation Authority to be utilized throughout the planning and design process;
- co-host, with Conservation Authority Staff, meetings organized by the Conservation Authority to facilitate the resolution of concerns relating to a proposed remedial *flood* and *erosion* control

work;

- review any *Section 16 Order* requests and attempt to resolve the issues of concern between the *Section 16 Order* requesters and the Conservation Authority before the *Minister* makes a decision regarding the request; and,
- where appropriate, submit an assessment to the Conservation Authority, upon project completion, commenting on the effectiveness of the Class EA process for meeting *public* concerns for the specific project and, where relevant, identify possible improvements (An example format for this report is found in Appendix H).

Guidelines for the administration and operation of the Community Liaison Committees are outlined in Appendix I of this Class EA.

4.2 Public Notification Requirements

In following the planning and design process for *remedial flood and erosion control projects*, there are points at which *public* notification must be given. The purpose of this section is to outline these requirements. Some key points in the process where *public* contact is required are shown in Table 3, Figures 1B and 1C. Appendix E provides sample notices. It must be noted, however, that these are the minimum requirements only. The extent of the *public* notification is up to the discretion of the Conservation Authority. The decision to consult further with the *public* would be based on the nature and extent of the project. The Class EA is a *proponent* driven process, and therefore, it is up to the *proponent* to determine the level of *consultation* required for a project, keeping in mind that the Class EA sets out the minimum requirements that must be followed by the *proponent*. In addition to publishing notices in the local press, other methods of notifying the *public* that a Conservation Authority may consider include radio/TVannouncements, notices posted in community facilities, notices posted at the site of the project and on the Conservation Authority and/or other website(s), and notices posted on social media platforms. Each Conservation Authority must determine for itself, on a project by project basis, whether it is appropriate and how to expand *public* notification opportunities. It is recommended that consideration be given to special timing requirements (e.g., frequency of meetings) identified by groups/associations wanting to participate in the process.

The first mandatory notification occurs when the Class EA process is initiated. At this point, *public* notification includes:

- A Notice of Intent to undertake a remedial flood and erosion control project shall be published in the local press. (A sample of this notice is contained in Appendix E.)
- A Notice of Intent to undertake a remedial flood and erosion control project shall be sent by direct mail to the Conservation Authority contact group mailing list and sent to the CO office.
- Conservation Authority staff shall cause a Community Liaison Committee to be formed (as applicable), taking into account interest expressed by the landowners who initiated the project and individuals notified through these activities.

A Notice of Completion is the second mandatory notification for a project for which a PP is prepared. The Notice of Completion is issued when the PP is filed.

• Notice of Completion for such projects shall be sent to all parties contacted in the first notification process who expressed an interest in the remedial work and sent to the CO office.

With regard to projects that involve preparation of an ESR, the second mandatory notification is a Notice of Completion, which is issued when the ESR is filed. Issuance of the Notice of Completion for such projects will involve the following:

• The Notice of Completion shall be published in the local press. (A sample of this notice is contained in Appendix E.)

- The Notice of Completion shall be sent by direct mail to the Conservation Authority contact group
 mailing list who expressed an interest in the project, the public, interested stakeholders, and the CO
 office.
- The Community Liaison Committee shall meet to discuss the ESR before the Notice of Completion to provide input and afterwards to address any comments received.

As necessary to address comments and/or changes to the PP or ESR, a Notice of Addendum (see Figure 1B and Section 3.8) shall be issued in the same manner as the Notice of Completion for the project (see samples in Appendix E).

A Notice of Completion or Notice of Addendum shall set out the dates of the comment period required by the Class EA following the issuance of the Notice of Completion or Notice of Addendum.

In the interest of good project management and as per Figures 1B and 1C, a Notice of Project Completion and a Notice of Project Construction Completion shall be sent to all *interested persons* who expressed an interest in *remedial flood and erosion control project* and sent to the CO office (see samples in Appendix E).

It is the responsibility of the Conservation Authority to explain to *interested persons* and Indigenous Communities the opportunities for participation under this Class EA. This includes, but is not limited to, the ability to request a *Section 16 Order* (see Section 7) on the grounds that the order may prevent, mitigate or remedy adverse impacts on constitutionally protected Aboriginal or treaty rights, and the availability of detailed information (e.g., Class EA, the PP and documentation, the ESR and documentation) at *public* location(s) for review by those who request it and when the study is being discussed with *interested persons* and Indigenous Communities.

${\bf TABLE~3}\\ {\bf SUMMARY~OF~NOTIFICATION~AND~DOCUMENTATION~REQUIREMENTS~UNDER~THE~CLASSEA}$

<u>ALL</u> stages of Public Notification and Project Documentation listed in the following table are required to be submitted to CO within the specified time-frames to allow for continuous tracking and *monitoring* of Conservation Authority activities under the Class EA. Information is used for the completion of CO's Annual Effectiveness Monitoring Report, which is a requirement under the approval of the Class EA.

Notification & Documentation Requirements	Reference in 2002 Class EA document	Explanation	Public Notification Requirements	Notification/ Documentation Requirements to CO and MECP
1. Notice of Intent	- Figure 1B - Section 4.2 - Appendix E	 Issued when study is to be initiated Invites publicto participatein study 	To be sent to: - Indigenous Communitie s - Local press - Contact groups	Notice to be sent to CO and MECP Regional Office at time of issuance to public. Notice to MECP Regional Office will include: Notice as a PDF attachment Completed "Project Information Form" Title/Subject of Email: location, type of Class EA, title of project
2. Notice of Completion	- Figure 1B - Section 4.2 - Appendix E	- Issued when study has been filed - Invites review of document and provision of comments to Conservation Authority - 30-day comment period	To be sent to: a) For PP - Indigenous communities - Those who expressed interest in study, the public, and interested stakeholders - Local press Contact Group - Other applicable parties (e.g., government agencies) b) For ESR - Indigenous Communitie s - Those who expressed interest in study, the public, and interested stakeholders - Local press Contact Group Other applicable parties (e.g., government agencies)	Notice to be sent to CO and MECP Regional Officeat time of issuance to public. Notice to MECP Regional Office will include: Notice as a PDF attachment Completed "Project Information Form" Title/Subject of Email: location, type of Class EA, title of project Notice will include statement regarding an opportunity to request a Section 16 Order

3. Notice of Addendum	- Figure 1B - Section 3.8 - Section 4.2 - Appendix E	- Study has already been completed but due to comments raised during public review, passage of time, change in environmental setting, or unforeseen circumstances, a change in the proposed undertaking may be needed Invites review of document and provision of comments to Conservation Authority - 30-day comment period	To be sent to: c) For PP - Indigenous communities - Those who expressed interest in study, the public, and interested stakeholders - Local press - Contact Group - Other applicable parties (e.g., government agencies) d) For ESR - Indigenous Communitie s - Those who expressed interest in study, the public, and other interested stakeholders - Local press - Contact Group - Other applicable parties (e.g., government agencies)	Notice to be sent to CO and MECP Region Office at time of issuance to public. Notice to MECP Regional Office will include: • Notice as a PDF attachment • Completed "Project Information Form" • Title/Subject of Email: location, type of Class EA, title of project Notice will include an opportunity to request a Section 16 Order for the change to the project
4. Notice of Project Completion	Figure 1BFigure 1CSection 4.2Appendix E	 Planning and design of project has been completed. Informs public that project is ready for construction 	To be sent to:- All those who expressed an interest in the project	Notice to be sent to CO at time of issuance to public.
a) Proponent Conservation Authority Evaluation Form – Part A	- Section 3.72 - Section 3.92 - Appendix F	- Provides CO with a summary of Conservation Authority's satisfaction with the various stages of the Class EA planning and design process Results used in CO's Annual Effectiveness Monitoring Report and the Five Year Review	None	Proponent Conservation Authority Evaluation Form – Part A to be submitted to CO within 30 days of "Notice of Project Completion"

5. Notice of Project Constructio n Completion	- Figure 1C - Section 4.2 - Appendix E	- Informs public that construction of project has been completed	To be sent to: - All those who expressed an interest in the project	Notice/documentation to be sent to CO and MECP Region Office at time of issuance to public.
a) Community Liaison Committee(CLC) Report (if applicable)	- Section 4.1.5 - Appendix H - Appendix I	- Provides CLC an opportunity to comment on the effectiveness of the Class EA process for meeting public concerns and identifying possible solutions Report completed after notice of project completion	Committee may include representatives from: contact group, local landowners, members of the general <i>public</i> , interest groups, agencies, etc.	If report completed, CO requests that it be sent to CO at time of issuance to contribute to Section 1(ii) of Annual Effectiveness Monitoring Report.
b) Post Construction Monitoring Report	- Section 3.9.2 - Figure 1C	- Reports on monitoring program for project Used to evaluate success of the project as wellas mitigative techniques and enhancem ent features To be prepared within one year of project construction unless project's monitoring program specifies otherwise - Report submitted in conjunction with notice of project - completion	To be sent to: - All those who expressed an interest in the project	Conservation Authority encouraged to transfer new knowledge obtained through Post Construction Effects Monitoring Reports to all Conservation Authorities
c) Proponent Conservation Authority Evaluation Form – Part B	- Section 3.72 - Section 3.92 - Appen dix F	- Provides CO with a summary of Conservation Authority's satisfaction with the various stages of the Class EA planning	None	Proponent Conservation Authority Evaluation Form – Part B to be submitted to CO within 30 days of "Notice of Project Construction Completion"

11.
and design
process
- Results used in
CO's Annual
Effectiveness
Monitoring
Report and the
- Five Year
Review

5.0 TRANSITION PROVISIONS

Where a project has commenced under a previous version of the Class EA, the requirements of the current Class EA will be applied to the rest of the process.

6.0 DURATION OF PROJECT AUTHORIZATION

It is recognized that for a variety of reasons, considerable time may lapse between the issuance of the Notice of Completion and the commencement of project construction. During such a delay, the proposed solution may no longer retain validity or site conditions may change. Therefore, as with other Class EA documents, if a *remedial flood and erosion control project* is authorized to proceed under the Class EA, but construction has not been initiated within five years of the date of the Notice of Completion being issued, the project shall be reviewed in accordance with the addendum process of this Class EA, and new documentation shall be prepared.

7.0 SECTION 16 ORDERS

Under the *EAA*, the *Minister* has the authority to make two types of orders with respect to an *undertaking* proceeding in accordance with a Class EA. This authority may be exercised by the *Minister* or their authorized delegate, if any.

The following summarizes the *Minister*'s authority under ss. 16 and 16.1 of the *EAA*, and the prohibitions in s.15.1.1. To the extent that there is a conflict between what is set out below and the provisions in the *EAA*, the provisions in the *EAA* prevail.

The *Minister* may, by order, declare that an *undertaking* is a Part II.3 project or impose conditions on the *undertaking*.

Section 16(1) and 16(3) Orders

The *Minister* may, on their own initiative, within a time limited period, declare an *undertaking* to be a Part II.3 project (which would require the *proponent* to prepare a comprehensive environmental assessment to proceed with the project), referred to as a s.16(1) order, or impose conditions on an *undertaking*, referred to as a s.16(3) order.

If the *Minister* is considering making an order on their own initiative, the *Minister* must make the order no later than 30 days after the end of the comment period set out in the Notice of Completion or Notice of Addendum, unless the *Director* provides a notice to the *proponent*, within the 30-day period, advising the *proponent* that the *Minister* is considering making a *Section 16 Order* (Notice of Proposed Order). If the *Director* issues a Notice of Proposed Order, the *Minister* may only make the *Section 16 Order* within 30 days of the *Director*'s notice being given to the *proponent* unless the notice includes a request for information.

If the Notice of Proposed Order includes a request for information, the *proponent* must provide that information to the *Director* within the deadline contained in the notice. When the information is received, the Ministry will

review the information and if the *Director* is satisfied that the *proponent* has provided the requested information, the *Director* will notify the *proponent* (Notice of Satisfactory Response). The *Minister* will then have 30 days to make a *Section 16 Order*. In this case, the following outcomes could apply:

- If the *Minister* issues a s.16(1) order, the *proponent* cannot proceed with the *undertaking* without first seeking and obtaining approval under Part II.3 of the *EA Act*, which involves the preparation of a comprehensive EA.
- If the *Minister* issues a s.16(3) order, the *proponent* must meet the conditions specified in the order in proceeding with their *undertaking*.
- If the *Minister* does not issue an order within 30 days of the Director giving a Notice of Satisfactory Response, the *proponent* can proceed with their *undertaking*.

If the *Director* is not satisfied with the information provided in response to a request for information in a Notice of Proposed Order or if the *proponent* fails to provide the information requested within the timeline provided in the *Director*'s notice, the *Director* will issue a Notice of Unsatisfactory Response and the *proponent* will be required to issue a new Notice of Completion or Notice of Addendum. The new Notice of Completion or Notice of Addendum, providing for a new comment period of at least 30 days, must be issued within the time period and following any directions specified by the *Director* in the Notice of Unsatisfactory Response (e.g., post information to the *proponent*'s website). In addition, the information specified in the Notice of Unsatisfactory Response must be provided to the *Director* for review. If the *Director* is satisfied with the information provided to the Ministry with the new Notice of Completion or Notice of Addendum, the *Director* will issue a Notice of Satisfactory Response. Once the Notice of Satisfactory Response is given, the *Minister* will have 30 days to issue an order if the *Minister* chooses to do so. In this case, the following outcomes could apply:

- If the *Minister* issues a s.16(1) order, the *proponent* cannot proceed with the *undertaking* without first seeking and obtaining approval under Part II.3 of the *EA Act*, which involves the preparation of a comprehensive EA.
- If the *Minister* issues a s.16(3) order, the *proponent* must meet the conditions specified in the order in proceeding with their *undertaking*.
- If the *Minister* does not issue an order within 30 days of the *Director* giving a Notice of Satisfactory Response, the *proponent* can proceed with their *undertaking*.

However, if the *Director* remains unsatisfied with the information provided when a new Notice of Completion or Notice of Addendum is issued or the *proponent* continues to not provide the requested information, the *Director* will issue another Notice of Unsatisfactory Response, thereby requiring the proponent to again issue a new Notice of Completion or Notice of Addendum, as the case may be, in accordance with any directions specified by the *Director* and provide the requested information to the *Director*.

Requests for Section 16 Orders on the grounds that the order may prevent, mitigate or remedy adverse impacts on Aboriginal or treaty rights

In addition, the *EAA* allows a person to request a *Section 16 Order* only on the grounds that the order may prevent, mitigate or remedy adverse impacts on Aboriginal or treaty rights. Requests that are not made on these grounds will not be considered by the *Minister*.

If a *Section 16 Order* request is received by the *Minister*, the proponent shall provide accurate and detailed information on the *Section 16 Order* request process to the *public* and to Indigenous communities. At a minimum, *proponents* must include information on the *Section 16 Order* request process in the Notice of Completion and any Notice of Addendum. The information in the notices should include: what the grounds for a request must be (i.e., that the order may prevent, mitigate or remedy adverse impacts on Indigenous or treaty rights), how to submit a request for a *Section 16 Order*, and, timing for submission of the request, and information that must be submitted to the Ministry in making a request. This includes:

- a. requester contact information, including full name;
- b. project name;
- c. proponent name;
- d. the type(s) of s. 16 order that is being requested;

- e. specific reasons on how an order may prevent, mitigate or remedy potential adverse impacts on Aboriginal or treaty rights;
- f. information about efforts to date to discuss and resolve concerns with the *proponent*; and
- g. any other information in support of statements in the request.

If a request for a *Section 16 Order* is received by *MECP*, *MECP* will contact the *proponent* for a response to the concerns raised in the *Section 16 Order* request. The *proponent* must respond in a timely manner with complete information.

For more information on the *Section 16 Order* process, please visit: https://www.ontario.ca/page/class-environmental-assessments-section-16-order.

8.0 OPERATION, MAINTENANCE OR RETIREMENT

Conservation Authorities shall endeavour to review all opportunities for incorporating environmental enhancements as part of project operations, maintenance or retirement activities (e.g., using materials of equal or better properties, etc.).

For the purposes of this Class EA, the term "operation" refers to operating a structure where the purpose, use, capacity and location remain the same as the project for which the proponent is authorized to proceed under this Class EA or its predecessor. Operation is considered to be a part of the project and is not independently subject to the planning anddesign process of this Class EA.

The term "maintenance" refers to the upkeep, repair and the replacement and/or upgrading of a structure, or its performance where the objective, and application remain unchanged, and the volume, size or capability of the structure does not change from the project for which the proponent is authorized to proceed under this Class EA or its predecessor. Maintenance is considered to be a part of the project and is not independently subject to the planning and design process of this Class EA.

The approval under the *EAA* as a maintenance activity does not preclude all other forms of approval necessary. A maintenance activity of special concern is dredging to maintain the efficiency of a structure. Various approvals may be required for dredging, transport and disposal from the MECP and other agencies and government bodies having *jurisdiction*. For dredging activities, as a minimum, the staff in the local Regional Office of the MECP will be contacted for *consultation*.

"Retirement" refers to a situation in which the purpose or use of a structural or capital work as approved under this Class EA or its predecessor, is no longer necessary and its operation is cancelled. Some retirement activities may involve the demolition of a structure or a change in the purpose, use, capacity or location of a structure which could result in potentially significant *environmental effects*. Such retirement activities shall be planned in accordance with the planning and design process.

"Retirement" of activities which only involve relinquishment of rights, such as operating or maintenance responsibilities, shall be completed without following the planning and design process of the Class EA, provided that the party assuming responsibility undertakes to continue to operate and maintain the structure or facility in the same fashion as in the past (i.e., the activities fall within the definition of operations/maintenance). Where a change in operation or maintenance is anticipated by the second party, the transfer shall not be made unless the second party meets all necessary requirements under the *EAA*.

If works are proposed that do not fall within the definitions of "operation," "maintenance", and "retirement" as above, they will be considered as new *undertakings* and subject to the planning and designprocess described in this Class EA.

9.0 EMERGENCY MEASURES

In the case of a natural disaster such as *flood*ing, sudden or accelerated soil *erosion* or slippage, situations may arise where a Conservation Authority must take immediate action to safeguard human life and mitigate damage to buildings, structures, or services. When such emergencies arise, necessary remedial measures shall be undertaken immediately.

The Conservation Authority shall notify the affected members of the *public* and affected government agencies, including the nearest Regional and District Office of the MECP and the EAB of the Ministry that emergency measures are about to be undertaken. If this is not possible, the appropriate contacts shall be made as soon as possible after the emergency has been addressed.

It is also the responsibility of the Conservation Authority to forward a written report of the emergency to the nearest Regional and District Office of the MECP, and the EAB of the MECP, within 14 working days following completion of actions taken to alleviate or correct the emergency situation.

The written report shall describe the following:

- the location and nature of the emergency;
- the physical, biological, socioeconomic and/or cultural effects of the emergency;
- actions taken to resolve the emergency;
- effectiveness of the actions taken (stop-gap, longer term, etc.) and;
- anticipated future remedial works required, if any.

Where further remedial work is necessary to ensure effectiveness of these emergency measures, the planning and design process described in this Class EA shall apply. However, it is possible that an emergency-specific planning process to meet time concerns may evolve from discussions with affected parties or agencies, the nearest MECP Regional Office and the EAB of the MECP.

10.0 CLASS ENVIRONMENTAL ASSESSMENT EFFECTIVENESS MONITORING AND REPORTING

It shall be the responsibility of the Conservation Authorities collectively, through CO, to monitor the effectiveness of the Class EA process to ensure sound environmental planning for *remedial flood and erosion control projects* and to ensure that the Class EA remains current and relevant.

The Class EA process is a self-assessment process and it is the responsibility of the Conservation Authority project manager to ensure that the planning process as set out in the Class EA document is undertaken. If concerns arise regarding the effectiveness of the Class EA process in addressing such things as, but not limited to, protection of the *environment* or *public* or Indigenous Community participation in the process then the Conservation Authority must raise these concerns with CO for collective discussion and resolution. If deficiencies are noted, CO shall undertake to address the issue by amending the Class EA document (Section 11.0) either immediately or at the time of the five-year review.

On an annual basis, CO will compile information on the projects that have been undertaken in accordance with this Class EA. An Annual Effectiveness Monitoring Report will be produced to determine:

- the number and types of projects initiated, planned and/or implemented in accordance with this Class EA:
- the problems that are experienced at the project level; and,
- the degree of effectiveness of the Class EA planning and design process in enablingenvironmental protection and encouraging participation.

The effectiveness of the Class EA will be identified by Conservation Authorities directly with CO and/or through the "Proponent Conservation Authority Evaluation Form" (Appendix F). CO will submit the Annual

Effectiveness Monitoring Report to the *Director*. This annual report will be submitted no later than January 31 for projects initiated, planned and/or implemented during the previous calendar year. The annual report will be made *publicly* available by posting on CO website. CO will provide MECP with the following information:

- a summary table listing all projects initiated, planned and/or implemented under the Class EA during the previous year. The summary table will include: the Conservation Authority*, location of the *undertaking**, name of *undertaking**, year initiated*, status (Notice stage: Intent-I; Filing-F, date; Addendum-ADD, date; Approval-A, date; Completion-C, date)**, the documentation level (i.e., PP or ESR)***, Section 16 Orders(y/n), Outcome.
- a statement indicating those projects undertaken using the Class EA for which *Section 16 Order* requests were made to the *Minister*; and of these, a summary of the outcome of the request
- identification of any problems, changes or actions that need to be considered in the five-year review, or sooner and a statement of effectiveness of the Class EA in providing an effective and efficient planning process and in protecting the *environment* based upon:
 - responses to the "Proponent Conservation Authority Evaluation Form" (Appendix F);
 - documentation of any implementation concerns or improvements brought to CO's attention in the previous year which may require amendments;
 - assessment of conditions imposed on a project as part of a *Section 16 Order* (Section 7.0).
- a compliance statement for the Class EA:
 - summarizing statements of compliance made by Conservation Authorities in the "Proponent Conservation Authority Evaluation Form (Appendix F)
 - addressing any terms and conditions in the *EAA* Notice of Approval (Order in Council) of the Class EA. A copy of the Notice of Approval will be attached.
 - addressing any "Notice of Amendment" issued by the *Minister* (Section 11.0).

In light of the fact that this Class EA is used infrequently (i.e., few projects per year) common process inefficiencies and other problems may not be identifiable at the end of a one-year period. CO will conduct a five-year review of the Class EA, for the lifetime of the approval, which will provide a larger sample of projects upon which to base recommendations (Section 11.3).

Conservation Authorities will retain on file copies of all documentation required for an *undertaking* under this Class EA for the purposes of the five-year review described in Section 11.3. This five-year review document willbe posted to CO's website.

^{*} as obtained from Conservation Ontario's copy of the project's Notice of Intent (Appendix E)

^{**} as obtained from Conservation Ontario's copy of the project's Notices (Appendix E)

^{***}as obtained from Conservation Ontario's copy of the project's Notice of Filing (Appendix E)

^{****} as obtained from Conservation Ontario's copies of Part II notices from MECP (Section 7.0, #4, 6, 7, and 8)

11.0 AMENDING CLASS EA DOCUMENTS

The following summarizes the process for requesting amendments to Class EAs and the authority for the *Director* and *Minister* to make amendments to Class EAs. To the extent that there is a conflict between what is set out below and the provisions in the *EAA* in respect of the authority of the *Minister* or *Director*, the provisions in the *EAA* prevail.

Section 15.4 of the *EAA* sets out the authority for the *Minister* and the *Director* to amend a Class EA. An amendment may be made at any time and may be initiated by the *Minister* or the *Director*, or as a result of a request for an amendment.

The *Minister* may amend a Class EA if the *Minister* is satisfied that the amendments are consistent with the purpose of the *EAA* and the public interest.

Examples of the types of amendments that the Minister may make include:

- 1. Improving the efficiency or the effectiveness of the process described in the document;
- 2. Adding new *undertakings*/projects to the Class EA;
- 3. Recategorizing existing *undertakings*/projects in the Class EA; and
- 4. Updating the Class EA to be consistent with new or updated guidelines, policies, regulations or legislation.

The *Director* may amend a Class EA to make any of the administrative changes set out in Section 15.4(5) of the *EAA* as described below.

Written requests for amendments to a Class EA must be submitted to the *Director*. In some cases, the *Minister* may not consider a requested amendment until the next review period, as described below.

Amendment Process

The two types of amendments, *Director* and *Minister*, are described in the following sections.

Director Amendments

The *Director* may make the following administrative amendments to a Class EA:

- 1. Correcting errors that are editorial or typographical in nature;
- 2. Updating references to a guideline, Act or regulation, or provisions or other portions of an Act or regulation;
- 3. Updating references to bodies, offices, persons, places, names, titles, locations, websites or addresses; or
- 4. Clarifying the existing text of the Class EA.

To request a *Director*'s amendment, a formal written request must be submitted to the *Director* and must include details on the proposed amendment and the reason for the request.

Based on the information before the *Director*, the *Director* will decide whether to amend the Class EA. The *Director* will notify the person given approval in respect of the class environmental assessment ("Class EA Holder") of any amendments.

The *Director* may also initiate an administrative amendment on their own initiative. The Class EA Holder will be advised in writing if an administrative amendment is made by the *Director*. The amendment will come into effect upon publication of a notice of the amendment in the registry under the *Environmental Bill of Rights*, 1993.

Minister Amendments

Requests for *Minister* amendments should be made in writing to the *Director*. The request should include the current text in the Class EA, the proposed changes and rationale for the changes, and revised text. *MECP* may request additional information regarding the requested amendment.

The *Minister* may also initiate an amendment on their own initiative. The Class EA Holder will be advised by the Ministry in writing if a *Minister*'s amendment is being considered.

As part of the request for an amendment, a consultation plan must be submitted to MECP. The consultation plan

may outline the method for consultation on the proposed amendments and identify the persons, agencies, ministries and Indigenous Communities to be consulted. The Class EA Holder will undertake consultation in accordance with the plan and is required to address and respond to any concerns that are raised during the consultation and provide those concerns and responses to the Ministry for consideration. This consultation will be relevant to the *Minister*'s obligation to ensure adequate *public* notice and an opportunity for *public* comment has been given in respect of any proposed amendments.

MECP will undertake consultation on any *Minister*-initiated amendments and may undertake additional consultation on requested amendments.

Based on the information before the *Minister*, the *Minister* may:

- a. amend the Class EA, as requested or amend with changes to what was requested, in accordance with s. 15.4(3) of the EAA; or,
- b. refuse to amend the Class EA.

The *Minister* will give written reasons to the Class EA Holder and to any other persons the *Minister* considers advisable.

11.1 Five Year Review of Class Environmental Assessment

Based upon the Five Year Review Report, CO will make a written submission to the *Director* recommending one of the following:

- a) Consolidate the recommended amendments and amend the Class EA (following procedures described in Section 11.0)
- b) Continue use of this Class EA

PART II: DESCRIPTION OF UNDERTAKINGS WITHIN THE CLASS

There are four situations in which remedial flood and erosion control projects may be undertaken. These are:

I Riverine Flooding

II Riverine and Valley Slope Erosion

III Shoreline Flooding

IV Shoreline Erosion

This section describes the alternative methods that may be considered for carrying out a specific remedial *undertaking* once it has been determined that nonstructural Conservation Authority program options will be ineffective in addressing the identified problem. The *alternatives* are not necessarily interchangeable. In some cases, one or more of the *alternatives* may be inadequate and several of the *alternatives* may be required in combination to solve the problem.

I RIVERINE FLOODING

In a *riverine* situation where flooding is occurring, there are several *alternatives* to address the problem. These include, but are not limited to:

i) Prevent Entry of Floodwater

To prevent floodwater from entering a specific area, berms (dikes) may be installed.

Berming

Generally constructed by mounding earth, and seeding or planting to promote soil stabilization, *berms* actas a barrier to the entry of floodwater on a property. The height is selected to protect to the *design storm*. There may be passive recreational trails that may already exist in the area, which the ConservationAuthority may wish to maintain as appropriate. These existing trails may have the potential to be of cultural heritage value or interest.

ii) Modify River Ice Formation and/or Break-up Processes

Where high water due to the formation and deposition of *frazil ice* or ice jams presents a *risk* of *flood* damages, it may be possible to modify the ice formation and break-up process to reduce the *risk*. Ice control booms can be effective to promote the formation of an earlier ice cover on a river, reducing the area of open water and *frazil ice* generation. Ice booms can also be used to hold an ice cover in place during break-up, so as to reduce the total volume of ice moving downriver into locations which are prone to the formation of ice jams.

iii) Increase Hydraulic Capacity of Waterway

In the case where the *floodplain* has been historically developed it may be necessary to alter the flow through the *channel* during *flood* events. One way of doing this is to increase the *hydraulic* capacity of the waterway, thereby allowing lower levels of water to overflow onto the *floodplain*. This may be accomplished using the following methods:

· Dam Decommissioning

Many dams in Ontario are nearing the end of their life expectancy and in many instances the purpose forwhich they were built no longer applies. Issues surrounding structural integrity and stability may require

that the dam be decommissioned in order to address safety concerns, eliminate long-term operating and maintenance costs and enhance local and downstream environmental conditions. Wherever possible, the principles of natural *channel* design should be employed when designing the post-dam condition of the watercourse. Stream corridor function should be recognized as fundamental to the restoration of the system to create a self-sustaining system that is in dynamic equilibrium.

• Bridge and Culvert Alterations

Bridges or culverts in smaller watercourses may significantly reduce the *hydraulic* capacity of the waterway. Where practical, the principles of natural *channel* design should be incorporated into the project. The adverse effect of these smaller structures may be eliminated by increasing the size of the waterway opening.

Bank Regrading

Regrading may be used to widen the *channel*, thereby increasing its capacity during flooding events. Regrading in this case would be designed to produce a *stable slope*. Further forms ofprotection may be necessary to ensure against *erosion*.

· Increase Bank Height

Hydraulic capacity of the waterway can be increased by increasing bank height. Bank height can be increased by adding a *berm* on the top of the existing bank or by installing concrete or *sheet pile*walls. Local drainage must be accommodated in the design.

· Revetments

Revetments refer to a bank protection or retaining structure located at the land/water interface. These protect the *channel* of the waterway from additional *sediment* load and maintain *channel capacity*. These can be constructed of log cribs, *rip rap*, *armour stone*, *gabion* baskets, concrete or *sheet pile* walls or interlocking brick.

· Channel Realignment

Relocation of the waterway may be used to increase its capacity. The new *channel* is designed and constructed to hold a higher capacity and then water is relocated to this new route.

Dredging

Excavation of accumulated *sediments* from the bottom of the waterway will increase the *hydraulic* capacity of the channel. Dredged material should be removed from the floodplain.

iv) Divert Water From Area

Potentially damaging floodwater is intercepted at a point upstream of the floodprone reach and routed to apoint remote from the floodprone area. This may be accomplished by construction of a:

Bypass Channel

A bypass *channel* is created which normally contains water only when the capacity of the natural waterway is breached. This *channel* then carries water away from the floodprone area.

v) Increase Upstream Storage

In the case where flooding damages are occurring in a *river reach* it may be possible to reduce this damage by detaining floodwater upstream. This may be accomplished by using one of the following methods.

• Bridge and Culvert Alterations

In smaller watercourses, these openings may be used to restrict flow through a floodprone section. Water may be held upstream or diverted from the main *channel* into a bypass channel.

· Dry Dams

Dry dams are used to retain water only during a specified design high flow event. Duringperiods of normal flow, the *reservoir* remains empty.

Weirs

Weirs are water control structures which discharge water flow over the crest height. Flows in this case cannot be manipulated.

· Wet Dams

Water control structures fitted with control gates or other control mechanisms that allow adjustments to be made to control the quantity of flow. In flooding events water is held upstream from the floodprone area. These dams retain some volume of water throughout the year.

II RIVERINE AND VALLEY SLOPE EROSION

In a *riverine* situation where *erosion* is occurring, there are several *alternatives* to address the problem. These *alternatives* include, but are not limited to:

i) Reduce Erosive Energy of Channel Flows

Protection of eroding banks can be achieved by reducing the erosive energy of the waterway. This reduction in the waters energy can be achieved by the following means.

· Instream Obstacles

In situations where drop structures are not possible because of restrictions to fish passage, instream obstacles may be placed over a longer distance of stream to reduce the water's energy. Generally large boulders or *armour stone* are used to accomplish this objective.

Decrease Gradient

Energy from the waterway may be reduced by decreasing the gradient within the reach where *erosion* is occurring. To decrease the gradient the length must be increased. The addition of meanders to the watercourse is generally used to accomplish this.

• Drop Structures (Weir, check dam, rock ramps)

On smaller streams it is sometimes feasible to reduce the erosive energy of flowing water. This can be accomplished by constructing drop structures, which consist of one or a series of *erosion*- resistant steps which dissipate energy.

ii) Protect From Erosive Energy of Channel Flows

When a bank is experiencing *erosion* it may be possible to provide protection from the erosive energy by applying treatments to the land/water interface. Where practical, the principles of natural *channel* design should be incorporated into the project.

Soil Bioengineering

Vegetation can be used to stabilize soil, slow *runoff* and dissipate its erosive energy and filter *sediment* from *runoff*. Soil Bioengineering combines live plant materials with structural measuresin order to stabilize the *slope* face and toe. The Conservation Authority shall endeavour to use plant species which are native and compatible with the local *flora*.

Temporary measures will be used to ensure that the site is not washed out under *flood* conditions prior to the establishment of a protective root system and vegetation ground cover.

Deflectors

Deflectors are used to direct water away from banks which are eroding. They are built instream generally from timber or through placement of large boulder material. The Conservation Authority shall endeavour to avoid the use of chemically treated timber in favour of untreated rot resistant wood (e.g., western red cedar, hemlock, white cedar, douglas fir, etc.) if a longer service life is required.

· Revetments

Revetments refer to a bank protection or retaining structure located at the land/water interface. These can be constructed of *rip rap, armour stone*, *gabion* baskets, concrete or *sheet pile* walls or interlocking brick.

• Channel Realignment

Relocation of the stream *channel* may be necessary where lateral bank cutting is critical and *slope* stabilization impractical. *Channel* realignments should be designed with consideration for natural *channel* processes including *sediment* transport and fluvial geomorphology.

iii) Stabilize Bank or Slope

In order to provide a stable *slope* and deter further *erosion* of the bank above the low flow channel, the following methods may be used.

Soil Bioengineering

Vegetation can be used to stabilize soil, slow *runoff* and dissipate its erosive energy and filter *sediment* from *runoff*. Soil Bioengineering combines live plant materials with structural measuresin order to stabilize the *slope* face and toe. The Conservation Authority shall endeavour to use plant species which are native and compatible with the local *flora*.

Temporary measures will be used to ensure that the site is not washed out under *flood* conditions prior to the establishment of a protective root system and vegetation ground cover.

Improve Internal Drainage

In situations where internal drainage is causing bank *erosion* and instability, this drainage can be improved through the use of french drains, interceptor drains, or tile drains.

• Improve Surface Drainage

Surface drainage on a *slope* can be improved by either directing water away from the *slope*, or by providing an *erosion* resistant swale which directs the water down the *slope* in a controlled manner.

Regrading of Slope

In cases where the bank is unstable, the *slope* may be adjusted through filling and/or cutting to a stable angle. If the *slope* is susceptible to deep-seated failure, a toe *berm* may also be necessary. This is often combined with an internal drainage system and *soil bioengineering*.

III SHORELINE FLOODING

Alternative remedial measures suitable to protect from shoreline flooding include preventing entry of floodwaters at a particular site, as well as reducing the wave uprush elevations by reducing wave energy offshore.

i) Prevent Entry of Floodwaters

The structural protection that can be built to hold the floodwaters back is an *impermeable dike*, *seawall* or revetment. The elevation of such a structure must take into account the increase in the water level and the wave action during an extreme storm event.

The following methods can be used to prevent the inundation of floodwaters.

• Artificial Nourishment (Beach, Berm and Dune)

This method of *flood* control allows the natural features to remain as effective wave energy dissipaters. *Artificial nourishment* or strengthening provides natural material to areas where there is a deficiency in the *sediment* supply. It usually requires continuous applications unless combined with other protection methods which protect from *erosion* processes.

· Dikes

The *dike* is typically built in the water to provide protection around a low-lying area against the inundation of floodwaters during extreme events. The purpose of the structure is to hold the land/water boundary and is not designed to protect the neighbouring shoreline

Seawalls

The *seawall* can be used for *flood* protection of the upland area. It is a hard, impermeable structure, built parallel to the *shore*, *designed to withstand extreme wave action*. It is often built of *armour stone* or concrete, at the land/water interface. Seawalls protect the area behind the structure and not the adjacent areas.

Revetments

The *revetment* can be used for *flood* protection of the upland area. It is a method of protection which prevents the waves or currents from reaching the embankment, scarp or shoreline behind the structure. They are typically built at the land/water interface and are usually *sloped* structures built of *armour stone* or *rip rap*. Revetments protect the area behind the structure and not the adjacent areas.

ii) Reduce Wave Energy

The wave action that reaches the shoreline can be reduced by building coastal structures (*offshore* and submerged *breakwaters* or barriers) but the *still water level* can not be reduced. Therefore, the structures must be designed for a combination of both the extreme water elevation and the wave action rather than justthe high water level as is done on the *riverine* systems. The following list contains some of the common methods used to reduce the incoming wave energy. One or a combination of these may be used.

• Artificial Nourishment (Beach, Berm, Dune)

This method of *flood* control allows the natural features to remain as effective wave energy dissipaters. *Artificial nourishment* or strengthening provides natural material to areas where there is a deficiency in the *sediment* supply. It usually requires continuous applications unless combined with other protection methods which protect from *erosion* processes.

• Offshore (Detached and Continuous) Breakwaters

Offshore breakwaters are barriers which are built to protect the area behind the structure by the promotion of a beach system which dissipates the wave energy. Offshore breakwaters are built a distance offshore and parallel to the shore. They can be continuous or detached. Islands are a variation of offshore breakwaters. They reduce but do not eliminate the wave action and create a calm area behind the structure. The wave diffraction is used to assist holding a beach in the lee of the structure.

• Offshore Low-Crested Breakwaters

Low-crested rock structures are built offshore, parallel to the shoreline. Energy is lost on the front side as waves overtop the structure. The top and backside of the structure must be designed to

withstand the energy of the overtopping waves. There are three main types of structures; the reef, statically stable low-crested and submerged *breakwater*.

The reef *breakwater* consists of a pile of stones that are dumped leaving the waves to shape the material. The statically stable low-crested *breakwater* is not designed for constant overtopping, but does allow energy to dissipate and pass over the top of the *breakwater*. The submerged *breakwater* is designed for waves to constantly overtop the structure.

IV SHORELINE EROSION

Alternative remedial measures suitable to address shoreline erosion include; reducing wave energy and enhancing natural processes, protecting from wave energy and stabilizing the slope through drainage orgrading improvements.

i) Reduce Wave Energy and Enhance Natural Processes

Various methods can be used to encourage development of a *beach* system. A new *beach* system can be developed through structural means or the existing *beach* system can be enhanced with *artificial nourishment*. The following list contains some of the common methods used to reduce the incoming wave energy and enhance the natural processes.

• Artificial Nourishment (Beach, Berm and Dune)

This method of *erosion* control allows the natural features to remain as effective wave energy dissipaters. *Artificial nourishment* or strengthening provides natural material to areas where there is a deficiency in the *sediment* supply. It usually requires continuous applications unless combined with other protection methods which protect from *erosion* processes.

Headland/Beach System

Headland/beach systems use large, armouring or concrete, hard points to anchor beaches or bay areas. They retain a reservoir of material in their beaches for use during an extreme storm event. Thewave diffraction around the headlands is used to hold the beach in the lee of the structure. The headlands consist of sloping structures with a rubble core, rip rap layers and armour stone onthe external sides.

Beach nourishment will be used to *fill* the area with either sand or cobble material. If *artificial nourishment* is not used to *fill* the *beach* areas then natural drift material may be taken out of the regional system and will cause a deficiency downdrift. Depending on the wave energy and directionan equilibrium plan shape will be attained for the *beach*.

• Offshore (Detached and Continuous) Breakwaters

Offshore *breakwater*s are barriers which are built to protect the area behind the structure by the promotion of a *beach* system which dissipates the wave energy. Offshore *breakwaters* are built a distance offshore and parallel to the *shore*. They can be continuous or detached. Islands are a variation of *offshore breakwaters*. They reduce but do not eliminate the wave action and create a calm area behind the structure. The wave diffraction is used to assist holding a *beach* in the *lee* of the structure.

Offshore Low-Crested Breakwaters

Low-crested rock structures are built offshore, parallel to the shoreline. Energy is lost on the front side as waves overtop the structure. The top and backside of the structure must be designed to withstand the energy of the overtopping waves. There are three main types of structures; the reef, statically stable low-crested and submerged *breakwater*.

The reef breakwater consists of a pile of stones that are dumped leaving the waves to shape the

material. The statically stable low-crested *breakwater* is not designed for constant overtopping, but does allow energy to dissipate and pass over the top of the *breakwater*. The submerged *breakwater* is designed for waves to constantly overtop the structure.

Coastal Wetlands

Land where the water table is at, near, or above the land surface long enough to promote theformation of wet soils or to support the growth of aquatic plants.

Where physical conditions are suitable, creation or restoration of coastal *wetlands* should be considered in conjunction with the construction of the *offshore breakwaters*. Aquatic plants may be established to increase the productivity and diversity of these areas for aquatic organisms as well as attenuate wave energy.

• Groynes

Groynes are structures which are placed perpendicular to the shoreline to create an accumulation *reservoir* of material in a *beach* system to dissipate the wave energy during an extreme storm event. *Groynes* can be *permeable* or impermeable and are commonly made of *armour stone*, concrete, timber and steel.

Beach nourishment should be included along with the construction of *groynes* in order to minimize the up and down-drift effects of the placement of the *groyne system*. The *beach* gradient of the nourishment material should be similar to the existing material if the same *beach* profiles are desired.

ii) Protect Shore From Wave Energy

Another method of protecting the shoreline is to build structures that are able to resist the natural forces and processes. The following list contains some of the common methods used to protect the shoreline from wave energy.

Shore-Connected Breakwaters (Sheet-Pile, Conventional, Naturally Armouring)
 Breakwaters arehard barriers which are built to protect land or water areas behind the structure from wave attack. The shore-connected *breakwaters* provide shelter in their *lee*, the area behind the structure. The commonly used *breakwaters* are rubble mound *breakwaters* and caisson type *breakwaters*

• Revetments (Naturally Armouring, Armour)

The *revetment* can be used for *erosion* protection of the upland area. It is a method of protection which prevents the waves or currents from reaching the embankment, scarp or shoreline behind the structure. They are typically built, at the land/water interface and are usually *sloped* structures built of *armour stone* or *rip rap*. Revetments protect the area behind the structure and not the adjacent areas.

Seawalls

The *seawall* can be used for *erosion* protection of the upland area. It is a hard, impermeable structure, built parallel to the *shore*, designed to withstand extreme wave action. It is usually built of *armour stone* or concrete, at the land/water interface. Seawalls protect the area behind the structure and not the adjacent areas.

Jetty

Jetties are built at the mouths of rivers to improve navigation, stabilize and keep the *channel* entrance open. They are placed perpendicular to the shoreline in the breaker zone and can be built of *armour stone*, concrete, and steel.

iii) Stabilize Bank or Slope

In the coastal area, *erosion* of the bluff or bank is usually a result of wave action at the toe of the *slope* or loss of the natural protective features such as *dunes*, *berms* and *beach*es fronting the shoreline. For this reason the forces due to the wave action must be addressed first before *slope* stability can be achieved. Therefore, the *slope*stability solutions must be carried out in combination with the coastal protection measures.

The bluff/bank instability problems along the shorelines are generally the same as along the river banks. Protection of natural features such as *beaches*, *berms* and *dunes* are necessary in order to stop *erosion* of the backshore and coast area (bluff/banks). In order to provide a stable *slope* and deter further *erosion* of the bank, the following methods may be used.

· Soil Bioengineering

Vegetation can be used to stabilize soil, slow *runoff* and dissipate its erosive energy and filter *sediment* from *runoff*. Soil Bioengineering combines live plant materials with structural measures in order to stabilize the *slope* face and toe. The Conservation Authority shall endeavour to use plant species which are native and compatible with the local *flora*. Temporary measures will be used to ensure that the site is not washed out under *flood* conditions prior to the establishment of aprotective root system and vegetation ground cover.

• Improve Internal Drainage

In situations where internal drainage is causing bank *erosion* and instability, this drainage can be improved through the use of french drains, interceptor drains, or tile drains.

• Improve Surface Drainage

Surface drainage on a *slope* can be improved by either directing water away from the *slope*, or by providing an *erosion* resistant swale which directs the water down the *slope* in a controlled manner.

• Regrading of Slope

In cases where the bank is unstable, the *slope* may be adjusted through filling and/or cutting to a stable angle. If the *slope* is susceptible to deep-seated failure, a toe/gravity *berm* may also be necessary. This is often combined with an internal drainage system and *soil bioengineering*.

APPENDIX A: TABLE A: IDENTIFYING EXPERT FEDERAL AUTHORITIES

(Source: Impact Assessment Agency of Canada)

The following reference information is offered to assist *proponents* in establishing contact with appropriate review agencies when certain situations are identified which result in various types of environmental impacts. For multi-jurisdictional Environmental Assessments (projects that require Federal Assessments concurrently with a Provincial Class EA), the Impact Assessment Agency of Canada (IAA) acts as the Federal Assessment Coordinator to coordinate the participation of federal authorities among themselves and with other jurisdictions and government, using specific duties and powers outlined in the IAA. The examples which follow are not expected to be comprehensive and the *proponent* is responsible to determine the appropriate agency to contact when different situations arise and different environmental impacts are identified.

ENVIRONMENTAL ISSUES	EXPERT FEDERAL AUTHORITY		
1. Environmental Effects (from definition of "effects within federal jurisdiction" in the <i>Impact Assessment Act</i>)			
Changes in the environment:			
2. general	Environment and Climate Change Canada		
3. air	Environment and Climate Change Canada		
4. land	Environment and Climate Change Canada Natural Resources Canada		
5. wildlife	Environment and Climate Change Canada		
6. fish and fish habitat	Fisheries and Oceans Canada		
7. soil	Agriculture and Agri-Food Canada		
8. forest resources	Natural Resources Canada		
9. humans	Health Canada		
10. water	Environment and Climate Change Canada Fisheries and Oceans Canada Natural Resources Canada		
Related changes in:			
11. sustainable use	Environment and Climate Change Canada		
12. human health conditions	Health Canada		
13. socio-economic conditions	Agriculture and Agri-Food Canada Environment and Climate Change Canada Fisheries and Oceans Canada Health Canada Indigenous and Northern Affairs Canada Industry, Natural Resources Canada		
14. cultural resources	Canadian Heritage Indigenous and Northern Affairs Canada		
15. Indigenous resource use	Indigenous and Northern Affairs Canada		
16. Indigenous land use	Health Canada		
17. historical, archaeological, paleontological and architectural resources	Canadian Heritage Natural Resources Canada Public Works Canada		
	Indigenous and Northern Affairs Canada		

18. management of protected areas – national parks,	Canadian Heritage
national historic sites, historic rivers	
and heritage canals	
19. CEAA Process and Procedures	Impact Assessment Agency of Canada Environment and Climate Change Canada
20. International Environmental Issues	Global Affairs Canada

APPENDIX B: BASELINE ENVIRONMANTAL INVENTORY

SECTION I - Location - To include the following:

- Name of Watershed and Tributary/Shoreline Reach
- Site location Municipality, Lot, Concession, street name, or GIS Coordinates, to aid in identification
- Landowners identify affected landowners, or users of property
- Local First Nation reserves or Indigenous Communities in watershed or along tributary, if applicable.
- Mapping at appropriate scale (e.g., 1:10,000) to locate site, and establish study area (e.g., valley or shoreline system).

SECTION II - Environmental Description

The broad definition of environment, as provided in the *EAA*, must be applied. For those elements for which a given project is likely to have an impact, baseline conditions will be determined. These are outlined on the checklist provided. A photographic record of the site should be taken at this time. Where applicable, the sources of this information (e.g., individuals, groups, agencies, published literature) shall be noted.

APPENDIX B: BASELINE ENVIRONMENTAL INVENTORY CHECKLIST

Physical

Presence and Extent of:

- unique landform
- existing mineral or aggregate resources extraction industries
- Earth Science Areas of Natural and Scientific Interest (ANSI's)
- · specialty crop areas
- · agricultural lands or production
- Niagara Escarpment
- Oak Ridges Moraine
- · environmentally sensitive/significant areas physical
- · air quality
- · agricultural tile or surface drains
- noise levels & vibration
- · high/storm water flow regime
- · low/base water flow regime
- · existing surface drainage and groundwater seepage
- · groundwater recharge/discharge zones
- · littoral drift
- other coastal processes
- water quality
- soil/fill quality
- contaminated soils/sediments/seeps
- existing transportation routes
- constructed crossings (e.g., bridges, culverts)
- · geomorphology
- other

Presence and Extent of:

Biological

- wildlife habitat
- · habitat linkages or corridors
- · significant vegetation communities
- environmentally sensitive/significant areas biological
- fish habitat such as, spawning or feeding areas, restriction of movement, environmental conditions (e.g., flow, temperature, oxygen levels)
- species of concern (e.g., Species at Risk, Vulnerable/Threatened/Endangered Species, conservation priorities - either flora or fauna)
- exotic/alien and invasive species
- wildlife/bird migration patterns
- wildlife populations
- · wetlands
- microclimate, (e.g., wind screening, snow accumulation, shading)
- Life Science ANSI's
- unique habitats
- · other

Cultural

Presence and Extent of:

- traditional land uses (e.g., harvesting)
- First Nations reserve or Indigenous community
- outstanding land claim
- transboundary water management issues
- riparian uses (e.g., water access, navigation, boating, fishing, cottages)
- recreational or tourist use of water body and/or adjacent lands (e.g., canoeing, trails)
- · recreational or tourist use of existing shoreline access locations
- · aesthetic or scenic landscapes or views
- archaeological resources, built heritage resources and cultural heritage landscapes
- historic canals
- federal property
- heritage river systems
- other

Socioeconomic

Presence and Extent of:

- surrounding neighbourhood or community
- · surrounding land uses or growth pressure
- existing infrastructure, support services, facilities (education, water supply, sewage)
- pedestrian traffic routes
- property values or ownership
- · existing tourism operations
- property/farm accessibility
- other

Engineering/ Technical

Presence and Extent of:

- rate of erosion in ecosystem
- sediment deposition zones in ecosystem
- flood risk in ecosystem
- slope stability
- existing structures
- · hazardous lands
- · hazardous sites
- other

APPENDIX C REFERENCE INFORMATION

The following reference information is offered to assist *proponents* in establishing contact with appropriate agencies when certain situations are identified which result in various types of environmental impacts. The examples which follow are not expected to be comprehensive and the *proponent* is responsible for determining the appropriate agency to contact when different situations arise and different environmental impacts are identified. This information is considered current as of the date of writing.

The Conservation Authority is responsible for ensuring that the *undertaking* meets the requirements of all legislation which is applicable at the time of planning and carrying out the *undertaking*.

SITUATION	MITIGATION REQUIRED	CONTACTS	LEGISLATION /APPROVALS /INFORMATION
Physical			
Unique Landforms	ensure physical characteristics of the landform are maintained	 Ministry of Natural Resources and Forestry (MNRF) Municipality Conservation Authority 	Watershed Management Plans
Existing Mineral or Aggregate Resources Extraction Industries	minimize or avoid impacts to existing operations	MNRFLocal operatorMunicipality	Aggregate Resources Act Planning Act, Provincial Policy Statement, 2020
Earth Science - Areas of Natural and Scientific Interest (ANSI"s)	retain present characteristics	MNRFConservation Authority	Planning Act, Provincial Policy Statement, 2020
Specialty Crop Areas	ensure project has no long term effect on viability, avoid or reduce short term impacts	Ontario Ministry of Agriculture, Food and Rural Affairs (OMAFRA)	Planning Act, Provincial Policy Statement, 2020

SITUATION	MITIGATION REQUIRED	CONTACTS	LEGISLATION /APPROVALS /INFORMATION
Agricultural Lands or Production	avoid or reduce impacts to agricultural land	OMAFRALocal Agricultural Representatives	Planning Act, Provincial Policy Statement, 2020
Niagara Escarpment	Comply with the requirements of the Niagara Escarpment Planning and Development Act	 Niagara Escarpment Commission (NEC) Conservation Authority 	Niagara Escarpment Planning and Development Act
Oak Ridges Moraine	ensure project complies with existing guidelines	Regional MunicipalityConservation Authority	Oak Ridges Moraine Conservation Plan Regional Official Plan Watershed Management Plans
Environmentally Sensitive/Significa nt Areas (physical)	ensure function and form retained	MunicipalityConservation Authority	Official Plan Watershed Management Plan
Air Quality	ensure equipment exhaust, dust and odour are controlled during construction	• MECP	
Agricultural Tile or Surface Drains	avoid or reduce impacts to existing drains avoid impacts to fisheries habitat	 OMAFRA Municipality Local Agricultural Representative Fisheries and Oceans Canada (DFO) 	Drainage Act Federal Fisheries Act; all projects for which the Conservation Authority is the proponent will be reviewed in accordance
Noise Levels & Vibration	conform with local bylaws as to hours of construction	Municipalities	Municipal Bylaws

SITUATION	MITIGATION REQUIRED	CONTACTS	LEGISLATION /APPROVALS /INFORMATION
High/Storm Water Flow Regime	ensure no adverse impacts on water levels, flood levels and on in stream erosion occur, both upstream and downstream of the project	 Conservation Authority Municipality Environmen t and Climate Change Canada (ECCC) MTO District Office MECP 	Conservation Authorities Act Watershed Management Plans Ontario Water Resources Act Canada Water Act MTO Drainage Manual (1997)
Low/Base Water Flow Regime	ensure no adverse impacts on water levels, base flow, water taking permits are taken into account in project design	 Conservation Authority MECP Municipality Environment 	Conservation Authorities Act Watershed Management Plans Ontario Water Resources Act
Existing Surface Drainage and Groundwater Seepage	ensure surface drainage patterns are maintained or compensated for	 MNRF MECP ECCC Conservation Authority MTO District Office 	Lakes and Rivers Improvement Act Ontario Water Resources Act Canada Water Act Conservation Authorities Act
Groundwater Recharge/ Discharge Zones	retain/enhance recharge/discharge characteristics and ensure any potential adverse impacts on connected aquifer systems are examined and avoided	MunicipalityConservation AuthorityMECP	Aquifer Management Plan Watershed Management Plans Ontario Water Resources Act
Located in vulnerable area identified in local assessment report	ensure compliance with local source protection plan	Conservation Authority/Source Protection Authority	Clean Water Act, 2006

SITUATION	MITIGATION REQUIRED	CONTACTS	LEGISLATION /APPROVALS /INFORMATION
Littoral Drift	ensure impacts on littoral drift are examined and compensated for	Conservation AuthorityMunicipality	Shoreline Management Plans Planning Act, Provincial Policy Statement, 2020
Other Coastal Processes	ensure impacts on wave activities are examined and compensated, (e.g., increasedwave reflection and diffraction)	Conservation AuthorityMunicipality	Shoreline Management Plans Planning Act, Provincial Policy Statement, 2020
Water Quality	ensure contamination of water does not occur	 MECP ECCC Municipality Conservation Authority 	Canadian Environmental Protection Act Canada Water Act Federal Fisheries Act, section 36(3) Water Management Policies / Guidelines Provincial Water Quality Objectives, MOE 1994 Evaluating Construction Activities Impacting on Water Resources guideline (February 1994) Fill Quality Guidelines for Lakefilling in Ontario:
Soil/Fill Quality	ensure contamination of soil/fill does not occur	МЕСР	Fill Quality Guidelines for Lakefilling in Ontario: Application of Sediment and Water Quality Guidelines to

SITUATION	MITIGATION REQUIRED	CONTACTS	LEGISLATION /APPROVALS /INFORMATION
Contaminated Soils/Sediment s/ Seeps	ensure contaminated soils are not present or are dealt with appropriately	• MECP • ECCC	Federal Fisheries Act Canadian Environmental Protection Act Environmental Protection Act Guidelines for Identifying Assessing and Managing Contaminated Sediments in Ontario, May 2008 Handbook for Dredging and Dredged Material Disposal in Ontario, updated January 2011 Ontario Regulation 153/04 (Records of Site Condition); and The accompanying Soil, Ground Water and Sediment Standards for Use Under Part XV.1 of the Environmental Protection Act
Existing Transportation Routes	eliminate or reduce impediments to present traffic flow	 Ontario Provincial Police (OPP) MTO District Office Municipality 	Public Transportation and Highway Improvement Act (PTHIA) MTO Drainage Manual (1997)
Constructed Crossings (e.g., Bridges, Culverts)	ensure impacts on existing crossings are determined, and either	MTO District OfficeMunicipality	Public Transportation and Highway Improvement Act (PTHIA)
Geomorphology	ensure impacts are examined and avoided or compensated for	MNRFConservation Authority	Natural Channel Systems, June 1994 Planning Act, Provincial Policy Statement, 2020

SITUATION	MITIGATION REQUIRED	CONTACTS	LEGISLATION /APPROVALS /INFORMATION
Lake Simcoe Watershed	Ensure project compliance withthe requirements of the Lake Simcoe Protection Plan	MECP Conservation Authority	Lake Simcoe Protection Act
Biological			
Wildlife Habitat	ensure disturbance to habitat is minimized oravoided	MNRFECCCConservation Authority	Fish and Wildlife Conservation Act Migratory Birds Convention Act Canadian Biodiversity Strategy Planning Act, Provincial PolicyStatement, 2020
Habitat Linkagesor Corridors	ensure disturbance to habitat in minimized oravoided	MNRFECCCConservation Authority	Canadian Biodiversity Strategy Fish and Wildlife ConservationAct Migratory Birds Convention Act
Significant Vegetation Communities	minimize clearing and provide for revegetation following construction	MNRFMunicipalityConservation Authority	Canadian Biodiversity Strategy Forestry Act WoodlandsImprovements Act Agreement Forests
Environmentally Sensitive/Significant ant Areas (biological)	ensure function andform is retained	MunicipalityConservation Authority	Official Plan Conservation Authority ESA Plan Watershed Management Plans

SITUATION	MITIGATION REQUIRED	CONTACTS	LEGISLATION /APPROVALS /INFORMATION
Fish Habitat	ensure spawning, feeding, and movement are not restricted, comply with the requirements of the Fisheries Act	MNRFDFOConservation Authority	Federal Fisheries Act; all projects for which the Conservation Authority is the proponent will be reviewed in accordance with the Fish Habitat Referral Protocol, 2009 Watershed Management Plans
Species of Concern	avoid impacts on species (e.g., Species at Risk, Vulnerable/ Threatened/ Endangered Species, Conservation priorities)_of both flora and fauna it should be noted that Indigenous Communities may identify species of concern or interest to their communities - medicinal, traditional etc	 ECCC MNRF Conservation Authority Local Indigenous Community 	Species at Risk Act Canadian Biodiversity Strategy Canada Wildlife Act Endangered Species Act, 2007 Watershed Management Plans Planning Act, Provincial Policy Statement, 2020 Constitution Act
Exotic/Alien and Invasive Species	eliminate or reduce <i>risk</i> of spreading or introduction	• ECCC • NDMNRF	Canadian Biodiversity Strategy
Wildlife/ Bird Migration Patterns	ensure disturbance to habitat is minimized or avoided; including seasonal habitat used for reproduction and /or stopover areas by migratory birds	• ECCC	Migratory Birds Convention Act
Wetlands	ensure function and form is retained, comply with the requirements of PPS, 2020	MNRF/MMAHMunicipalityECCCConservation Authority	Planning Act, Section 2.3 Provincial Policy Statement, 2020 Official Plan

Microclimate	ensure impacts regarding windscreening, snow accumulation, shading are considered and accounted for		
--------------	---	--	--

SITUATION	MITIGATION REQUIRED	CONTACTS	LEGISLATION /APPROVALS /INFORMATION		
Life Science ANSI's	retain characteristics	• MNRF	Planning Act, Provincial Policy Statement, 2020		
Unique Habitats	retain/enhance present characteristics and functions	MunicipalityMNRFConservation Authority	Official Plan Planning Act, Provincial Policy Statement, 2020		
Unique Habitats	retain/enhance present characteristics and functions - Municipality - MNRF - Conservation Authority		Official Plan Planning Act, Provincial Policy Statement, 2020		
Cultural					
Traditional Land Uses/ First Nation Reserve or Indigenous Community	Ensure interests are identified and where possible prevent or mitigate any potential adverse effects the project may have on Indigenous interests according to present guidelines	 Ministry of Indigenous Affairs (IAO) MNRF – DistrictOffice Local Indigenous Community 			
Outstanding Land Claim or Treaty Rights	Ensure claims or treaty rights are identified and where possible prevent or mitigate any potential adverse effects the project may have on Indigenous claims or treaty rights.	 Indigenous and 	Constitution Act		

Transboundary Water Management Issues	Ensure in-water work in interconnecting channels of international boundary waters (e.g., St Mary's River, Detroit &St. Clair Rivers, Niagara River and St. Lawrence River) does not impact water levels, flow, and quality.	ECCC • Global Affairs Canada	Boundary Waters Treaty Act
SITUATION	MITIGATION REQUIRED	CONTACTS	LEGISLATION /APPROVALS /INFORMATION
Riparian uses	ensure impacts are reduced to water access, boating, cottages	LandownersMunicipalityConservation Authority	
Recreational or Tourist Use of Water Body and/or adjacent lands	avoid impacts to existing routes for navigation and existing or planned trails	 Transport Canada Regional Ministry of Tourism, Culture and Sport (MTCS) office Municipal or Area Tourism Trade Association Relevant Local Recreational Associations 	Canadian Navigable Waters Act, approval of constructionin a water body and of shoreline construction for navigation safety
Recreational or Tourist Use of Existing Shoreline Access Locations	avoid or minimize impacts	 Municipal or Area Tourism Trade Association Relevant Local Recreational Associations Regional MCM office Local Tourist Operators 	

Aesthetic or Scenic Landscapes or Views	ensure that impacts to views are examined and accounted for	MunicipalityCommunity	
SITUATION	MITIGATION REQUIRED	CONTACTS	LEGISLATION /APPROVALS /INFORMATION

Archaeological Resources, Built Heritage Resources and Cultural Heritage Landscapes	 ensure resources are protected ensure that impact to archaeological potential areas where identified are adequately assessed 	MCM-Heritage Branch Municipality Local Historical Board or Organization Municipal Heritage Committee Parks Canada Conservation Authority	Ontario Heritage Act- Two regulations set out the criteria for determining whether a property has cultural heritage value or interest: Ontario Regulation 9/06 and Ontario Regulation 10/06 Historic Sites and Monuments Act Historical Parks Act Planning Act, Provincial Policy Statement, 2020 Guidelines for Preparing the Cultural Resource Component of Environmental Assessments (Ministry of Culture and Communications/Ministry of the Environment, 1992 "Standards and Guidelines for Consultant Archaeologists" (MTCS, 2011) "Standards and Guidelines for the Conservation of Historic Places in Canada" (Parks Canada, 2003) "Guidelines on the Man-Made Heritage Component of Environmental Assessments (Ontario Ministry of Culture and Recreation, reprinted 1981)" of Environmental Assessments (Ontario Ministry of Culture and Recreation, reprinted 1981)
SITUATION	MITIGATION REQUIRED	CONTACTS	LEGISLATION /APPROVALS /INFORMATION

Historic Canals	comply with provisions	Canadian Heritage	Special Provisions may apply to specific Canals e.g., Canada - OntarioRideau Trent Severn (CORTS) Agreement
Federal Property	comply with Federal requirements	Owner	Impact Assessment Act
Heritage River Systems	retain characteristics	MNRFConservation Authority	
Socioeconomic			
Surrounding Neighbourhood or Community	Surrounding Neighbourhood or Community	Surrounding Neighbourhood or Community	Surrounding Neighbourhood or Community
Surrounding Land Uses or Growth Pressure	Surrounding Land Uses or Growth Pressure	Surrounding Land Uses or Growth Pressure	Surrounding Land Uses or Growth Pressure
Existing Infrastructure, Support Services, Facilities	Existing Infrastructure, Support Services, Facilities	Existing Infrastructure, Support Services, Facilities	Existing Infrastructure, Support Services, Facilities
Pedestrian Traffic Routes	provide safe access to pedestrians during construction, restore access following completion	CommunityMunicipality	
Property Values or Ownership	consider effects of project on property value, in the case of instream work contact MNR re ownership of bed of watercourse	MunicipalityLocal Real Estate BoardMNRF	Public Lands Act Lakes and Rivers Improvement Act
Existing Tourism	avoid or reduce negative impacts of project on surrounding operations	• MTCS	

SITUATION	MITIGATION REQUIRED	CONTACTS	LEGISLATION /APPROVALS /INFORMATION		
Property/Farm	ensure access is maintained or compensated for	Private Landowners			
Engineering / Technical					
Rate of Erosion in	Ensure no adverse impacts on erosion in ecosystem Rate of Erosion in	Conservation Authority	Conservation Authorities Act		
Sediment Deposition Zones in Ecosystem	Ensure no adverse impacts on stability of dynamic deposition zones (e.g., beach)	 Conservation Authorities Municipaliti es 	Conservation Authorities Act Planning Act, Provincial Policy Statement, 2020		
Flood Risk in Ecosystem	ensure flooding susceptibility is not increased	Conservation AuthoritiesMunicipalities	Conservation Authorities Act Planning Act, Provincial Policy Statement, 2020		
Slope Stability	ensure no adverse impacts on slope stability	Conservation AuthoritiesMunicipalities	Conservation Authorities Act Geotechnical Principles for Stable Slopes Great Lakes-St. Lawrence River, Shoreline Policy (Terraprobe, 1994)		
Existing Structures	ensure structural integrity of existing structures before and after project via the owner of the structure	Owner of Structure			
Hazardous Lands	ensure development complies with Provincial Policy Statement requirements	Conservation AuthorityMunicipality	Conservation Authorities Act Planning Act, Provincial Policy Statement, 2020		

Hazardous Sites	ensure development complies with Provincial Policy Statement requirements	Conservation Authorities Act Planning Act, Provincial Policy
		Statement, 2020

APPENDIX D PROJECT PLAN FORMAT

1. Introduction

- Explanation of Project Plan and relationship of the *undertaking* to the *Environmental Assessment Act*;
- Purpose of the *undertaking*;
- Description of the study area;
- General description of the *undertaking*;
- Rationale for the *undertaking*;

2. <u>Background</u>

- Explanation of the history of the problem;
- Identification of previous studies;
- Justification of Conservation Authority involvement given the nature of the *undertaking* and its direct relationship to the policies, programs and watershed or shoreline plan or strategy of the Conservation Authority.

3. <u>Baseline Inventory</u>

• As on file; (see Section 3.5 "Preparation of a Baseline Environmental Inventory")

4. Examination of Alternatives

• As on file; (see Section 3.6 "Evaluation of Alternative Methods for Carrying Out Remedial Project" and Section 3.7 "Selection of a Preferred Alternative")

5. Environmental Screening

• As on file; (see Section 3.7.1 "Detailed Environmental Analysis of the Preferred Alternative")

6. Summary

- Comments received from screening;
- Discussion of how any concerns have been addressed;
- Outline of monitoring program which will be implemented (see Section 3.9).

APPENDIX E Sample Notification Forms

SAMPLENOTICE OF INTENT

Ministry of the Environment, Conservation and Parks

		Conservation Authority		
The	Conservation Authority	has commenced a study regarding	located	. This project is being
considered in order to provide pro	•			
Control Projects approved for thi	s type of undertaking. You	s study, which is subject to the Class Enviror ur input will be incorporated in the planning mation, please contactat		
Companyation Authority Nomes				
Conservation Authority Name: Telephone:				
Fax:				
Address:				
<u>-</u>				
Email:				
Website:				
Subject to comments received as a construction of this project. SAMPLE NOTICE OF COMPLE	•	e receipt of necessary approvals and funding	, the Conservation Authority inter	nds to proceed with the
(in the case of a PP this is sent t	to all who expressed an inte	erest in the project and Conservation Ontar ress and sent to Contact Group, all who expr Conservation Authority		Conservation Ontario)
		Conscivation Audionty		
The		ty has now completed the Environmental Stu		
loc	ated	•	. The ESR has been p	
loc	ated		. The ESR has been p	
loc the Class Environment	ated ntal Assessment for Remedi	ial Flood and Erosion Control Projects, appr	. The ESR has been poved for projects of this type.	repared in accordance with
loc the Class Environment	ated ntal Assessment for Remedi	•	. The ESR has been poved for projects of this type.	repared in accordance with
As described in the E Interested persons are	ated	ial Flood and Erosion Control Projects, appr	The ESR has been proved for projects of this type.	repared in accordance with
As described in the E Interested persons are library, website, etc.)	ated	ial Flood and Erosion Control Projects, appropriate in the Conservation Authority office. Comments to this office, within 30 calendar d	The ESR has been proved for projects of this type.	repared in accordance with
As described in the E Interested persons are library, website, etc.). Conservation Author	ated	ial Flood and Erosion Control Projects, apprority is proposing to	The ESR has been proved for projects of this type.	repared in accordance with
As described in the E Interested persons are library, website, etc.)	ated	ial Flood and Erosion Control Projects, appropriate in the Conservation Authority office. Comments to this office, within 30 calendar d	The ESR has been proved for projects of this type.	repared in accordance with
As described in the E Interested persons are library, website, etc.) Conservation Author Telephone:	ated	ial Flood and Erosion Control Projects, appropriate in the Conservation Authority office. Comments to this office, within 30 calendar d	The ESR has been proved for projects of this type.	repared in accordance with
As described in the E Interested persons are library, website, etc.) Conservation Author Telephone: Fax:	ated	ial Flood and Erosion Control Projects, appropriate in the Conservation Authority office. Comments to this office, within 30 calendar d	The ESR has been proved for projects of this type.	repared in accordance with
As described in the E Interested persons are library, website, etc.). Conservation Author Telephone: Fax: Address: Email:	ated	ial Flood and Erosion Control Projects, appropriate in the Conservation Authority office. Comments to this office, within 30 calendar d	The ESR has been proved for projects of this type.	repared in accordance with
As described in the E Interested persons are library, website, etc.) Conservation Author Telephone: Fax: Address:	ated	ial Flood and Erosion Control Projects, appropriate in the Conservation Authority office. Comments to this office, within 30 calendar d	The ESR has been proved for projects of this type.	repared in accordance with
As described in the E Interested persons are library, website, etc.) Conservation Author Telephone: Fax: Address: Email: Website: In addition, a request project (i.e., requiring	ated	ial Flood and Erosion Control Projects, appropriate in the Conservation Authority office. Comments to this office, within 30 calendar d	The ESR has been proved for projects of this type. opies are also available for review ays from the date of this notice. der imposing additional condition ounds that the requested order ma	repared in accordance with
Toc the Class Environment As described in the E Interested persons are library, website, etc.). Conservation Author Telephone: Fax: Address: Email: Website: In addition, a request project (i.e., requiring impacts on constitution Requests should spec	ated	ial Flood and Erosion Control Projects, appropriate in proposing to	The ESR has been proved for projects of this type. opies are also available for review anys from the date of this notice. der imposing additional condition ounds that the requested order many your full name and contact information.	s or declaring the project a Part II.3 y prevent, mitigate or remedy adverse nation.
Toc the Class Environment As described in the E Interested persons are library, website, etc.). Conservation Author Telephone: Fax: Address: Email: Website: In addition, a request project (i.e., requiring impacts on constitution Requests should spec	ated	ial Flood and Erosion Control Projects, appropriate in proposing to	The ESR has been proved for projects of this type. opies are also available for review anys from the date of this notice. der imposing additional condition ounds that the requested order many your full name and contact information.	s or declaring the project a Part II.3 y prevent, mitigate or remedy adverse nation.

777 Bay Street, 5th Floor Toronto ON M7A 2J3 minister.mecp@ontario.ca

and

Director, Environmental Assessment Branch Ministry of the Environment, Conservation and Parks 135 St. Clair Avenue West, 1st Floor Toronto ON M4V 1P5 EABDirector@ontario.ca

Requests should also be sent to the ______ Conservation Authority by mail or e-mail. Please visit the Ministry's website for more information on requests for orders under section 16 of the *Environmental Assessment Act* at: https://www.ontario.ca/page/class-environmental-assessments-part-ii-order

Prior to making such a request, however, concerned parties are encouraged to speak with the Conservation Authority to seek a resolution of their concerns.

Subject to any Section 16 Orders or Section 16 Order requests, the ______ Conservation Authority may proceed to implement the project without further public notice 30 days following the expiry date of the comment period specified in this notice.

All personal information included in your request – such as name, address, telephone number and property location – is collected under the authority of section 30 of the *Environmental Assessment Act* and is collected and maintained for the purpose of creating a record that is available to the general public. As this information is collected for the purpose of a public record, the protection of personal information provided in the *Freedom of Information and Protection of Privacy Act* (FIPPA) does not apply (s.37). Personal information you submit will become part of a public record that is available to the general public unless you request that your personal information remain confidential.

SAMPLE NOTICE OF ADDENDUM (in the case of a Project Plan this is sent to all who expressed an interest in the project and Conservation Ontario) (in the case of an ESR this is to be published in the local press and sent to all who expressed an interest in the project and Conservation Ontario) Conservation Authority _Conservation Authority has completed a review of the Environmental Study Report (ESR) regarding_ located (the Project). The ESR has been prepared in accordance with the ClassEnvironmental Assessment for Remedial Flood and Erosion Control Projects, approved for projects of this type. As a result of (comments received during the review of this document, the passage of time, etc.), changes to the Project have been proposed in order to (address issues of concern, ensure the Project is designed for current environmental conditions, etc.). These changes have been outlined in an Addendum to the ESR. Interested persons are invited to review this addendum document at the Conservation Authority office. Copies are also available for review at (local municipal office, library, Website, etc.). You may provide comments to this office, within 30calendar days from the date of this notice Conservation Authority Name: Telephone: Fax: Address: Email: Website: In addition, a request to the Minister of the Environment, Conservation and Parks for an order imposing additional conditions or declaring the proposed change to the Project a Part II.3 project (i.e., requiring a comprehensive environmental assessment) may be made on the grounds that the requested order may prevent, mitigate or remedy adverse impacts on constitutionally protected Aboriginal and treaty rights. Requests should include your full name and contact information. Requests should specify what kind of order is being requested (additional conditions or declaring the project a Part II.3 project), explain how an order may prevent, mitigate or remedy potential adverse impacts, and include any supporting information. The request should be sent to: Minister of the Environment, Conservation and Parks Ministry of the Environment, Conservation and Parks 777 Bay Street, 5th Floor Toronto ON M7A 2J3 minister.mecp@ontario.ca Director, Environmental Assessment Branch Ministry of the Environment, Conservation and Parks 135 St. Clair Avenue West, 1st Floor Toronto ON M4V 1P5 EABDirector@ontario.ca

Requests should also be sent to the _____Conservation Authority by mail or e-mail. Please visit the Ministry's website for more information on requests for orders under section 16 of the Environmental Assessment Act at: https://www.ontario.ca/page/class-environmental-assessments-part-ii-order

Prior to making such a request, however, concerned parties are encouraged to speak with the Conservation Authority to seek a resolution of their concerns.

Subject to any Section 16 Orders or Section 16 Order requests, the ______Conservation Authority may proceed to implement the proposed change to the Project without further public notice 30 days following the expiry date of the comment period specified in this notice.

All personal information included in your request—such as name, address, telephone number and property location—is collected under the authority of section 30 of the Environmental Assessment Act and is collected and maintained for the purpose of creating a record that is available to the general public. As this information is collected for the purpose of a public record, the protection of personal information provided in the Freedom of Information and Protection of Privacy Act (FIPPA) does not apply (s.37). Personal information you submit will become part of a public record that is available to the general public unless you request that your personal information remain confidential.

	Conservation Authority
The	Conservation Authority has now completed the planning and design process approved under the
Environmental Assessr	$nent\ Act\ in\ the\ Class\ Environmental\ Assessment\ for\ Remedial\ Flood\ and\ Erosion\ Control\ Projects\ for\ undertaking\ a\ remedial\ Flood\ and\ Erosion\ Control\ Projects\ for\ undertaking\ a\ remedial\ Flood\ and\ Erosion\ Control\ Projects\ for\ undertaking\ a\ remedial\ Flood\ and\ Erosion\ Control\ Projects\ for\ undertaking\ a\ remedial\ Flood\ and\ Erosion\ Control\ Projects\ for\ undertaking\ a\ remedial\ Flood\ and\ Erosion\ Control\ Projects\ for\ undertaking\ a\ remedial\ Flood\ and\ Erosion\ Control\ Projects\ for\ undertaking\ a\ remedial\ Flood\ and\ Erosion\ Control\ Projects\ for\ undertaking\ a\ remedial\ Flood\ and\ Erosion\ Control\ Projects\ for\ undertaking\ a\ remedial\ Flood\ and\ Erosion\ Control\ Projects\ for\ undertaking\ a\ remedial\ Flood\ and\ Erosion\ Control\ Projects\ for\ undertaking\ a\ remedial\ Flood\ and\ Erosion\ Control\ Projects\ for\ undertaking\ a\ remedial\ Flood\ and\ Erosion\ Control\ Projects\ for\ undertaking\ a\ remedial\ Flood\ and\ Erosion\ Control\ Projects\ for\ undertaking\ a\ remedial\ Flood\ and\ Erosion\ Control\ Projects\ for\ undertaking\ a\ remedial\ Flood\ and\ Erosion\ Control\ Projects\ for\ undertaking\ a\ remedial\ Flood\ and\ Erosion\ Control\ Projects\ for\ undertaking\ a\ remedial\ Flood\ and\ Erosion\ Control\ Projects\ for\ undertaking\ a\ remedial\ Flood\ and\ Erosion\ Control\ Projects\ for\ undertaking\ a\ remedial\ Flood\ and\ Erosion\ Control\ Projects\ for\ undertaking\ a\ remedial\ Flood\ and\ Erosion\ Ero$
flood and erosion con	trol project regarding_located
We thank you for your	interest, and for your participation in the planning of this project.
	Notice of Project Completion", the "Proponent Conservation Authority Evaluation Form: Part A" d and submitted to Conservation Ontario.) **CONSTRUCTION COMPLETION
	n interest in the project and Conservation Ontario*)
to be sent to all who expressed a	
(to be sent to all who expressed al	Conservation Authority Project Name:
This project has bee <i>Projects</i> , approved u	en completed in accordance with the Class Environmental Assessment for Remedial Flood and Erosion Control under the Environmental Assessment Act for projects of this type. All monitoring program commitments have been NCLUDE IF APPROPRIATE: including any conditions requiring monitoring that were imposed on the project in

SAMPLE NOTICE OF PROJECT COMPLETION

APPENDIX F:

Proponent Conservation Authority Evaluation Form

The Proponent Conservation Authority Evaluation Form: Part A and Part B is a necessary part of evaluating the effectiveness of this Class EA and will be used by Conservation Ontario to deliver oncommitments made in Sections 10 and 11 of this Class EA. It is a necessary part of retaining our approval under the *Environmental Assessment Act* for this class of undertakings.

Part A: This part of the evaluation form must be completed and days of the date stated on the "Notice of Project Comp	
Conservation Authority	Project Name
This project has been planned in accordance with the <i>Clas Erosion Control Projects</i> , approved under the <i>Environment</i>	· ·
Responsible Project Manager	Date

Please rate your satisfaction level with the following stages of the Class EA Process.

		Least Satisfied			Most Satisfied	
Initiation of the Class EA Process	1	2	3	4	5	
Examination of Environmental Planning & Design Principles	1	2	3	4	5	
Review of Selection of Preferred Conservation Authority Program	1	2	3	4	5	
Preparation of a Baseline Inventory	1	2	3	4	5	
Evaluation of Alternative Methods for Carrying out Project	1	2	3	4	5	
Selection of Preferred Alternative Method	1	2	3	4	5	
Detailed Environmental Analysis of the Preferred Alternative Method	1	2	3	4	5	
Selection of Documentation Level	1	2	3	4	5	
Report Preparation (level of detail required)	1	2	3	4	5	
Notification Requirements	1	2	3	4	5	
Requests for Section 16 Orders (if applicable)	1	2	3	4	5	
Amendment Process (if applicable)	1	2	3	4	5	
Participation Levels (level of interest, ability to resolve issues)	1	2	3	4	5	
Class EA Effectiveness Monitoring (Conservation Ontario Annual Effects Monitoring Report, Five Year Review Report)	1	2	3	4	5	

Additional detail explaining the satisfaction level assigned may be attached to this form. Where your satisfaction level rates 1 or 2, additional detail should be attached and contribute to:

- Clarification of ambiguous areas of the document and procedure
- Improvement or streamlining of the planning and design process in areas where problems may have arisen
- Identification of need to extend the Class EA to undertakings that were not previously included
- Identification of need to withdraw the Class EA from undertakings which were previously included

• Updating information provided in the document (e.g., Appendix C)

Part B: This part of the evaluation form must be completed and subm 30 days of the date stated on the "Notice of Project Constru	
Conservation Authority	Project Name
This project has been completed in accordance with the <i>Class E</i> and <i>Erosion Control Projects</i> , approved under the <i>Environmen</i> monitoring program commitments have been met for the project conditions requiring monitoring that were imposed on the project 7.0)].	tal Assessment Act for projects of this type. All at INCLUDE IF APPROPRIATE: including any

Date

Please rate your satisfaction level with the following stages of the Class EA Process.

Responsible Project Manager

	Least		ľ	Mos	t
	Satisfied		Satisfied		fied
Construction Monitoring	1	2	3	4	5
Amendment Process (if applicable)	1	2	3	4	5
Report Preparation (level of detail required)	1	2	3	4	5
Project Results (outcomes of the monitoring report;	1	2	3	4	5
issues successfully resolved)					
Notification Requirements	1	2	3	4	5
Class EA Effectiveness Monitoring	1	2	3	4	5
(Conservation Ontario Annual Effectiveness Monitoring					
Report, Five Year Review Report)					

Additional detail explaining the satisfaction level assigned may be attached to this form. Where your satisfaction level rates 1 or 2, additional detail should be attached and contribute to:

- Clarification of ambiguous areas of the document and procedure
- Improvement or streamlining of the planning and design process in areas where problems may have arisen
- Identification of need to extend the Class EA to undertakings that were not previously included
- Identification of need to withdraw the Class EA from undertakings which were previously included
- Updating information provided in the document (e.g., Appendix C)

APPENDIX G

ENVIRONMENTAL STUDY REPORT FORMAT

1. Introduction

- Explanation of an ESR and relationship of the undertaking to the Environmental Assessment Act;
- Purpose of the undertaking;
- Description of the study area;
- General description of the *undertaking*;
- Rationale for the undertaking;

2. Background

- Explanation of the history of the problem;
- Identification of previous studies;
- Justification of Conservation Authority involvement given the nature of the *undertaking* and its direct relationship to the policies, programs and watershed or shoreline plan or strategy of the Conservation Authority.

3. Baseline Inventory

• As on file; (see Section 3.5 "Preparation of a Baseline Environmental Inventory")

4. Examination of Alternatives

• As on file; (see Section 3.6 "Evaluation of Alternative Methods for Carrying Out Remedial Project" and Section 3.7 "Selection of a Preferred Alternative")

5. Environmental Screening

As on file; (see Section 3.7.1 "Detailed Environmental Analysis of the Preferred Alternative")

6. Summary

- Comments received from screening;
- Discussion of how the concerns that have been addressed, and what value judgements have been made, i.e., the acceptability of the net impact due to the merits of the project;
- Outline of monitoring program which will be implemented (see Section 3.9).

APPENDIX H: COMMUNITY LIAISON COMMITTEE REPORT EXAMPLE FORMAT

As per Section 4.1.5, members of a Community Liaison Committee may submit an assessment to the Conservation Authority, after Notice of Project Construction Completion, commenting on the effectiveness of the Class EA process for meeting publicconcerns for the specific project and, where relevant, identify possible improvements.

Please rate the Committee's satisfaction level with the following as it pertains to the Class EA Process to address concerns associated with this project.

	<u>Least</u>		Most		
	Satis	sfie	d S	atis	<u>fied</u>
Initiation of the Class Environmental Assessment Process	1	2	3	4	5
Examination of Environmental Planning and Design Principles	_	$\overline{2}$			
Review of Selection of Preferred Conservation Authority Program	1	2	3	4	5
Preparation of a Baseline Inventory	1	2	3	4	5
Evaluation of Alternative Methods for Carrying Out Project	1	2	3	4	5
Selection of Preferred Alternative Method	1	2	3	4	5
Detailed Environmental Analysis of the Preferred Alternative Method	1	2	3	4	5
Selection of Documentation Level	1	2	3	4	5
Report Preparation	1	2	3	4	5
Notification	_	2	_	-	-
Participation Levels		2	_		-
Conservation Authority's Ability to Understand Concerns		2	_		-
Conservation Authority's Accommodation of Concerns	_	2	_	-	-
Provision of Sufficient Education Opportunities to Increase Your Level of	1	2		4	5
Project Results	1	2	3	4	5

Please outline any areas of problems or concerns or points where expectations were not addressed by the Class EA process.

APPENDIX I: COMMUNITY LIAISON COMMITTEE, GUIDELINES FOR ADMINISTRATIONAND OPERATION

The Class EA states that a Community Liaison Committee (CLC) shall be established on a project by project basis for each remedial flood and erosion control work undertaken in accordance with the Class EA. The formality of a CLC's structure and composition should be proportional to the amount of public interest in an *undertaking*. (A CLC for a non-controversial PP, for example, should be less structured than for a more substantial *undertaking* generating more public concern). With this in mind, the following are presented as guidelines only. The Conservation Authority will establish specific Terms of Reference for the CLC's on a project-by-project basis.

Purpose

As outlined in the text of this document, key functions include:

- to assist the Conservation Authority in obtaining public input
- to identify issues of concern regarding a remedial project
- to review information and provide comments to the Conservation Authority to be utilized during the planning and design process
- to disseminate information

Membership

The Conservation Authority shall strive to ensure that the membership of the CLC is representative of all views respecting a proposed project. The number of members will be determined on a project by project basis. The Conservation Authority has the discretion to select members of the Committee, but shall do so through an open and accountable forum.

Members may include:

- individuals or representatives of groups who expressed an interest in the remedial project
- local Indigenous Community representatives
- members of the Conservation Authority Boards

(not to be confused with technical advisory committees, or review agency staff)

Administration

With the establishment of a CLC, the Conservation Authority will determine the level of formality of the CLC's structure and composition.

This will result in:

- A timetable of meeting dates established
- In more formalized cases, rules of order for meetings would be established, and the election of a Chairman would occur

The support to be offered by the Conservation Authority, to the CLC, will also be determined, in most instances on a case by case basis. Individual Conservation Authorities may establish their own guidelines relating to this matter.

As a minimum, the Conservation Authority will provide:

- meeting facilities
- clerical support, word processing, copying etc.

APPENDIX J

GLOSSARY OF TERMS

Alternate Methods: Alternate methods of carrying out the proposed *undertaking* are different ways of doing the same activity. Alternate methods could include consideration of one or more of the following: alternative technologies; alternative methods of applying specific technologies; alternate sites for a proposed *undertaking*; alternate design methods; and alternative methods of operating any facilities associated with a proposed *undertaking*.

Alternatives: Both alternative methods and alternatives to a proposed undertaking.

Alternatives To: Alternatives to the proposed *undertaking* are functionally different ways of approaching and dealing with a problem or opportunity.

Alternative Remedial Measures: Alternative ways of approaching a problem situation once it is determined that an *undertaking* under the Class EA is appropriate. Each type of remedial measure has a number of method/design alternatives that can be considered.

Alternative Solutions: Alternative ways of solving a documented deficiency, including the alternative of doing nothing. An assessment of alternative solutions must precede determination of *alternative remedial measures* and alternative methods/designs.

Archaeological Potential: The likelihood that a property contains archaeological resources. Criteria for determining archaeological potential are established by the Province, but municipal approaches which achieve the same objective may also be used. Archaeological potential is confirmed through archaeological fieldwork undertaken in accordance with the *Ontario Heritage Act*.

Archaeological Resources: Includes artifacts, archaeological sites and marine archaeological sites. The identification and evaluation of such resources are based upon archaeological fieldwork undertaken in accordance with the *Ontario Heritage Act*.

Armour Stone: Quarried rock material that is used in the construction of shoreline or streambank protection devices. When used as shore protection it dissipates wave energy and reduces erosion.

Artificial Nourishment: The provision of additional *beach* material to areas where there is a deficiency in the sediment supply.

Beach: The zone of unconsolidated material that extends landward from the average annual low water level to either the place where there is marked change in material or physiographic form, the line of permanent vegetation, or the high water mark.

Berm: An embankment built around a low lying area.

Bioengineering: see "Soil Bioengineering"

Breakwater: A structure protecting a shore area, harbour, anchorage, or basin from wave action.

Built Heritage Resource: One or more significant buildings, structures, monuments, installations, or remains associated with architectural, cultural, social, political, economic or military history and identified as being important to a community. These resources may be identified through designation or heritage conservation easement under the *Ontario Heritage Act*, or listed by local, provincial or federal jurisdictions.

Channel: A natural stream that conveys water; a ditch or channel excavated for the flow of water.

Channel Capacity: The maximum flow that is contained within a natural or engineered channel that does not overflow the adjacent lands.

Class Environmental Assessment (Class EA): Means the Class EA that was approved under the *EAA*, and which sets out the *undertakings* to which the approval applies and the applicable planning process for those *undertakings*. It was historically referred to as the "parent" document. A Class EA is usually approved for routine *undertakings* that have predictable environmental effects that can be readily managed.

Commitment: Represents a guarantee from a proponent about a certain course of action, that is, "I will do this, at this time, in this way." Proponents acknowledge these guarantees by documenting obligations and responsibilities, which they agree to follow, in environmental assessment documentation. Once the Minister of the Environment and Cabinet approve an application, the commitments within the document are often made legally binding as a condition of approval. Commitments are found in *environmental reports* for projects. Although not approved by the Minister and Cabinet, they represent guarantees from a proponent about a certain course of action.

Comprehensive Environmental Assessment: Refers to an environmental assessment under Part II.3 of the Environmental Assessment Act.

Conservation: The wise use and management of natural resources to maintain, restore, enhance and protect the quantity and quality of the resources for sustained benefit.

Consultation: A two-way communication process to involve Indigenous communities, *interested persons*, government agencies and the *public* in the planning, implementation and monitoring of a proposed *undertaking*, or in the context of Class EAs, in the determination of the planning process itself. Consultation is intended to:

- Identify concerns;
- Identify relevant information;
- Identify relevant guidelines, policies and standards;
- Facilitate the development of a list of all required approvals, licenses or permits;
- Ensure that relevant information is shared about the proposed *undertaking*;
- Encourage the submission of requests for further information and analysis early in the Class EA process;
- Enable the proponent to make informed decisions about the project;

Cultural Heritage Landscape: A defined geographical area of heritage significance which has been modified by human activities and is valued by a community. It involves a grouping(s) of individual heritage features such as structures, spaces, archaeological sites and natural elements, which together form a significant type of heritage form, distinctive from that of its constituent elements or parts. Examples may include but are not limited to, heritage conservation districts designated under the *Ontario Heritage Act*; and villages, parks, gardens, battlefields, mainstreets and neighbourhoods, cemeteries, trailways and industrial complexes of cultural heritage value.

Dike: An earthen berm constructed for the purpose of holding back floodwater.

Director: refers to the Director of the Environmental Assessment Branch (EAB) of MECP.

Design Storm: A storm of a magnitude which will generate specified flows given certain conditions. This is used as a design standard for protective measures.

Drop Structures: One, or a series of, erosion resistant steps, constructed across the width of a stream or river.

Dry Dams: A dam designed to retain water upstream only during a specified high flow event. The reservoir of these dams remains dry during periods of normal flow.

Dune: A nearly horizontal part of the beach, formed by the deposition of material by wind action.

Earth Science ANSI (Area of Natural or Scientific Interest): Areas designated by the Ministry of Natural Resources and Forestry as containing natural features that have values related to protection, natural heritage appreciation, scientific study or education.

Ecosystem: A dynamic totality comprised of interacting living and non-living components which encompasses the interacting components of sunlight, air, water, soil, plants, and animals (including humans), within the system.

Environment: The *Environmental Assessment Act* defines "environment" to mean:

- a) Air, land or water,
- b) Plant and animal life, including human life,
- c) The social, economic and cultural conditions that influence the life of humans or a community,
- d) Any building, structure, machine or other device or thing made by humans,
- e) Any solid, liquid, gas, odour, heat, sound, vibration or radiation resulting directly or indirectly from human activities, or
- f) Any part or combination of the foregoing and the interrelationships between any two or more of them.

Environmental Assessment Act (EAA): Ontario's Environmental Assessment Act, R.S.O. 1990, c. E18. (

Environmental Effect: The effect that a proposed *undertaking* or its alternatives has or could potentially haveon the environment, either positive or negative, direct or indirect, short- or long-term.

Environmental Report: Any report or documentation prepared for a *remedial flood and erosion control project* which describes how the project was planned to meet the requirements of the approved Class EA. It is typically called an environmental study report. Also known as Project Plan (PP), project file, environmental screening report, environmental study report, consultation and documentation record. The names vary by Class EA.

Erosion: A term used in this document collectively referring to a) The wearing away of the land surface by running water, wind, ice or other geological agents; b) Detachment and movement of soil or rock fragments by water, wind, ice or gravity; c) Instability of a slope.

Fauna: A collective term for animal species present in an ecosystem.

Fill: Any material deposited by any agent so as to fill or partly fill a channel, valley, or other depression.

Flood: A rise in the water level resulting in the inundation of areas adjacent to a lake or stream channel not ordinarily covered by water.

Flood Event: Riverine A flood occurrence typically measured by return period. (i.e., a 100-year return period has a 1% probability of being equalled or executed in any given year.)

Flood Event: Shoreline The 100 Year Flood Level means the peak stillwater level due to the combined occurrences of mean monthly lake levels and wind setup which is equalled or exceeded in one percent of all the years. In connecting channels and the St. Lawrence River, the 100 Year Flood Level is the peak instantaneous stillwater

level that is equalled or exceeded in one percent of all the years.

Flood Plain: The area adjacent to a watercourse which is inundated as a result of flows exceeding the *channel capacity* of the watercourse. Floodplain can be defined according to *design storms* which inundate specified areas depending on certain conditions.

Floodproofing: A combination of structural changes and/or adjustments incorporated into the basic design and/or construction or alteration of individual buildings, structures or properties subject to flooding so as to reduce or eliminate flood damages.

Flora: The collective term for the plant species present in an ecosystem.

Frazil Ice: Surface ice which forms on rapidly flowing rivers, the movement of the water preventing the ice crystals from forming a solid sheet.

Gabion: A rectangular or cylindrical wire mesh cage filled with rock and used in protecting against erosion.

Geomorphology: The physical features of the earth and ongoing processes which shape landforms.

Gradient: Change of elevation, velocity, pressure or other characteristics per unit length; slope.

Groundwater: Subsurface water in zone of saturation.

Groyne: A shore protection structure built (usually perpendicular to the shoreline) to trap littoral drift or retard erosion. The resulting beach provides shore protection.

Groyne Field (groyne system): A series of groynes acting together to protect a section of shore.

Habitat: The place or site where an animal or plant community naturally or normally lives. The environment in which the life needs of a plant or animal organism, population, or community are supplied.

Hazardous Lands: Property or lands that could be unsafe for development due to naturally occurring processes. Along shorelines of large inland lakes, this means the lands including that covered by water, between defines offshore distance or depth and the furthest landward limit of the flooding, erosion, or dynamic beach hazard. Along river and stream systems, this means the land, including that covered by water, to the farthest landward limit of the flooding or erosion hazard limits.

Hazardous Sites: Property or lands that could be unsafe for development and site alteration due to naturally occurring hazards. These may include unstable soils (sensitive marine clays (leda), organic soils) or unstable bed rock (karst topography).

Headland: A hard structure constructed perpendicular to the shoreline, for the purpose of building or protecting a beach by trapping littoral drift.

Hydraulic: The movement of water through conveyance systems.

Ice Control Boom: A line of connected floating timbers stretched across a watercourse for the purpose of modifying ice formation and/or break-up processes.

Impervious/Impermeable Soil: A soil through which water, air or roots cannot penetrate.

Interested Persons: Individuals or organizations with an interest in a particular *undertaking*. Persons with an interest in a particular *undertaking* often include neighbours and individuals, environmental groups or clubs, naturalist organizations, agricultural organizations, sports or recreational groups, organizations from the local

community, municipal heritage committees, ratepayers associations, cottage associations, Indigenous Communities and businesses. Interested persons are not required to demonstrate that they will personally be affected by a particular *undertaking*. Interested persons are often called stakeholders.

Island: A method of shoreline protection, viewed as a wide ultimate off-shore breakwater, mostly circular or oval in shape. Islands are used predominantly to provide habitat improvements as well as to protect the shoreline from the erosive forces of wave action by dissipating the wave energy before the wave intercepts the shore.

Jurisdiction: The extent of territory over which authority may be legally exercised.

Landform: A discernible natural landscape, such as a floodplain, stream terrace, plateau, or valley.

Lee: Shelter, or part or side sheltered from wind and waves

Life Science ANSI (Area of Natural and Scientific): Areas designated by the Ontario Ministry of Natural Resources and Forestry as containing natural features that have values related to protection, natural heritage appreciation, scientific study or education.

Littoral Cell: A self contained coastal sediment system that has no movement of sediment across its boundaries. The longshore limits are defined by natural or artificial barriers where net sediment movement changes direction or becomes zero.

Littoral Drift: The movement of sediment along a shoreline by prevailing currents and oblique waves.

MECP: Ministry of the Environment, Conservation and Parks.

Mediation: A dispute resolution process in which a neutral third party (mediator) who is acceptable to all parties assists disputants in reaching a mutually acceptable agreement. The mediator has no authority to impose a settlement and participation in the process is voluntary.

Microclimate: The climatic condition of a small area resulting from the modification of the general climatic conditions.

Minister: Minister of the Environment, Conservation and Parks.

MNRF: Ministry of Natural Resources and Forestry.

Monitoring: The activities carried out by the applicant after approval of an *undertaking* to determine the environmental effects of the *undertaking* "effects monitoring"). Monitoring can also refer to those activities carried out by the Ministry of the Environment to ensure that an applicant complies with the conditions of approval of the Class EA ("compliance monitoring").

Effectiveness monitoring is a third type of monitoring in which an applicant evaluates how effectively its Class EA is working in the planning and implementation of its *Class Environmental Assessment Projects*.

Offshore Breakwater: A method of shoreline protection, defined as a shore parallel structure, separated from the shore under all water levels. Offshore breakwaters are used to protect shorelines from the erosive forces of wave action by dissipating the wave energy before the wave intercepts the shore.

Permeable/Pervious: Capable of transmitting air or liquid.

Pile: A long, heavy timber or section of concrete or metal to be driven into the ground or lakebed to provide support or protection.

Proponent: Defined in the Environmental Assessment Act as a person who,

- a) Carries out or proposed to carry out an undertaking or project, or
- b) Is the owner or person having charge, management or control of an undertaking or project.

For the purposes of the Notice of Approval of Class EA proponent refers to CO's member Conservation Authorities, as defined in the *Conservation Authorities Act*, who will be carrying out the proposed class of *undertakings*, or CO on behalf of the Conservation Authorities.

Public: Includes interest groups, associations, and individuals.

Regional Environmental Assessment Coordinator: The assigned staff person from one of *MECP*'s five regional offices. Environmental Assessment Coordinators administer provincial environmental assessment requirements by managing the Ministry's technical review, ensuring that concerns specific to the Ministry's mandate are provided to the *proponent* to be addressed, and providing guidance on the specific processes, provisions and requirements of Class EAs.

Regulations: Statutory controls, enacted through legislation, for the purpose of controlling land and water use.

Remedial flood and erosion control projects: The *undertakings* to which this Class EA applies, as described in Section 2.3.

Remedial Projects: Non-structural/structural works which are intended to reduce *risk* of damages to human life and property caused by flooding, erosion and/or other water related hazards.

Reservoir: Impounded body of water or controlled lake in which water is collected or stored.

Revegetation: The provision of plant materials to an area presently devoid of such.

Revetment: A sloped facing of stone, concrete etc. built to protect an embankment or shore structure against erosion and failure by wave action or currents.

Rip rap: A protective layer of quarrystone, usually of mixed size, graded within wide size limit, placed to prevent erosion, scour, or sloughing of an embankment or bluff.

Risk: The chance that is associated with any action where harm or loss can be encountered. The *risk* associated with building in the floodplain can be assigned a percentage value based upon the degree of flood susceptibility of the proposed development.

River Reach: A section of a watercourse containing a set of specified characteristics, depending on the criteria (e.g., geomorphology, aquatic habitat, etc.)

Riverine: Of or pertaining to inland streams or rivers as opposed to lakeshores.

Rock Ramps: Sloped, riffle-like grade control structures made of rocks and installed on the channel bed. Rock ramps are designed to give a natural appearance and provide erosion control, enhanced aquatic habitat, free upstream and downstream movement of aquatic organisms, and oxygenation of stream water.

Runoff: The conveyance of surface water caused by precipitation and/or snowmelt.

Seawalls: Hard, impermeable structures, built parallel to the shore, designed to withstand extreme wave action.

Section 16 Order: An order issued under Section 16 (1) or 16 (3) of the EAA.

Sediment: Solid material, both mineral and organic, that is in suspension, is being transported, or has been moved

from its site or origin by air, water, gravity or ice and has come to rest on the earth's surface either above or below sea level.

Sheet Pile: A steel pile with a slender, flat, cross section to be driven into the ground or lakebed and linked or interlocked with like members to form a vertical wall or bulkhead.

Shore: The area of interface between land and water extending from the lakeward limit of the littoral zone landward to the first major change in terrain.

Shore Reach/Shoreline Reach: Portions of the shoreline containing similar physiographic or biological characteristics and shore dynamics such as erosion rates, similar flood elevations, etc., and include shore alignment, offshore bathometry, fetch characteristics, sediment transport rates, flood susceptibility, land use suitability, and environmental similarity.

Slope: The degree of deviation of a surface from horizontal, measured in a numerical ratio, percent or degrees.

Soil Bioengineering: The use of woody vegetative plants and cuttings often in combination with structural measures, for the purpose of stabilizing eroding slopes. The vegetative matter serves as a structural component, drain, and barrier to earth movement.

Stable Slope: The angle a slope would achieve when toe erosion is absent.

Still Water Level: The result of the combined occurrence of the static water level and a storm surge.

Storm Event: A rainfall event where the amount of rain that falls is measured as opposed to the volume of runoff. One storm referred to is the 1:100 Year Storm: the storm that produces an amount of rainfall that based on historical data occurs on the average once in 100 years.

Surface Runoff: That component of precipitation that results in overland flow and becomes a temporarypart of streamflow.

Storm Surge: A rise above the normal water level on the shoreline due to the action of wind stress on the water surface.

Toe Erosion: The erosion which occurs at the toe of slopes, largely as a result of the continuous removal of earthen material by waves and currents.

Topography: The relative positions and elevations of the natural or built features of an area that describe the configuration of its surface.

Undertaking: Has the same meaning as the word 'undertaking" as defined in the EAA.

Urban Runoff: Storm water generated from urban or urbanizing areas.

Watershed: The area drained by a river or lake system. A drainage area, drainage basin or catchment area.

Watershed Jurisdiction: The area over which a single Conservation Authority has jurisdiction.

Watershed Planning: Planning developed by a Conservation Authority to set goals, objectives and strategy for the conservation and development of water and land resources within a watershed or watershed jurisdiction.

Weathering: Mechanical and chemical processes that fragment and decompose rock materials.

Weir: Device for measuring or regulating the flow of water.

Wet Dams: Water control structures, fitted with control gates or other mechanisms that allow adjustments to be made to control the quantity of flow. The dams control some volume of water throughout the year.

Wetlands: Lands that are seasonally or permanently covered by shallow water, as well as lands where the water table is close to or at the surface. In either case, the presence of abundant water has caused the formation of hydric soils and has favoured the dominance of either hydrophytic or water-tolerant plants. The four major types of wetlands are swamps, marshes, bogs and fens. Land being used for agricultural purposes, that are periodically 'soaked' or 'wet', are not considered to be wetlands in this definition. Such lands, whether or not they were wetlands at one time, are considered to have been converted to other uses.

Wildlife: A term used in this document to refer to all forms of animal life including insects amphibians, reptiles, birds, and mammals.

APPENDIX K

Issues and Outcomes of Class Environmental Assessment for Remedial Flood and Erosion Control Projects Review

Issues [Identified in the <i>Proposed Terms of Reference</i> (Conservation Ontario, May 19, 2000; Approved September 1, 2000)]	Outcomes [As reflected in the 2002 Class EA document]
Updates/Clarification	
1) Flood & erosion control technical updates As indicated in this Class EA, Table 2.0 "Summary of the Class Undertakings" is not intended to be exhaustive since it cannot anticipate new, innovative approaches of addressing the four flood and erosion problem situations. Consideration, however, was given to the inclusion of alternative methods/designs to the Class EA document. For example, ice control booms were identified as a method to address riverine flooding.	Table 2.0, Part II, and the Appendix J: Glossary have been updated to reflect current practices and current technical terms.
2) Review/Updates of the Areas of Concern The areas of concern for staff to consider when reviewing a project are physical, biological, cultural, socioeconomic and engineering/technical. These same considerations are used for the environmental inventory, detailed environmental analysis, monitoring, and to identify reference information.	Table 3.0 and Appendix B and C have been updated to reflect current practices and technical terms
3) Updates resulting from <i>amendments</i> to the <i>Conservation Authorities Act (CAA)</i> and the <i>Environmental Assessment Act (EAA) and Ontario Regulation 334/90</i>	Updates specifically for: CAA - All Section 1 including 1.3 "Funding & Approval Mechanisms" EAA - Section 7.0 "Part II Orders"; Section 2.2 modified to make justification consistent with EAA Ont Regulation 334/90 under EAA - Table 1.0
4) Updates to reflect legislative changes	Appendix C has been updated including wording from Fisheries and Oceans Canada (DFO) to address current DFO/Conservation Authority agreements under section 35 of Federal <i>Fisheries Act</i>
5) Updates to reflect current discussions around role of Aboriginal peoples in provincial environmental regulatory regimes	Section 4.1 has been updated to reflect current policy and information provided by the Ministry of Aboriginal Affairs (MAA)

Issues [Identified in the <i>Proposed Terms of Reference</i> (Conservation Ontario, May 19, 2000; Approved	Outcomes [As reflected in this Class EA document]
6) Public Notification Methods	
Generally, practitioners and stakeholders are satisfied with the current levels of public <i>consultation</i> . The Class EA will be updated to include new venues for public <i>consultation</i> such as websites, newsletters, and/or cable channels. The Class EA will include a reminder that the proponent Conservation Authority should confirm whether some groups/associations have special timing requirements due to frequency of their meetings, etc. and that these requirements be given due consideration.	- addressed in Section4.0, 4.2 "Public Notification Requirements"
Other improvements will be considered as they arise, such as a recommendation for an informal site meeting	- addressed in Section 3.1.2 "Preliminary Site Analysis"
7) Federal Environmental Assessment Process: Triggers Some projects included in the class could potentially trigger a federal assessment under the CEAA. It is important that the relevant federal interests are addressed and the responsible federal agencies have been involved.	The Class EA planning and design process has been revised to include a new Section 1.2.5 "Status Under the CEAA". It includes direction on assessing whether the CEAA is triggered by the class of undertakings. A detailed Table B is provided in Appendix A This material was obtained through the Canadian Environmental Assessment Agency. The details on triggers will allow Conservation Authority staff to anticipate Federal involvement and allow Conservation Authority staff to notify them of projects early in the process.
8) Federal Environmental Assessment Process: Harmonization The Class EA Terms of Reference document indicated that the Class EA would address the need to harmonize both EA processes, and comply with the requirements of the pending federal-provincial agreement on harmonization.	The Federal and Provincial governments have not reached agreement on harmonization and <i>amendments</i> to the CEAA have been introduced in the Legislature. This Class EA will be amended, if necessary, to reflect approved <i>amendments</i> to the CEAA using the mechanisms provided in Section 11.0 of this Class EA. The Class EA planning and design process (Section 1.2.5) includes an explanation of the relationship to
	1.2.5) includes an explanation of the relationship to the Federal process and staff are encouraged to contact Federal Departments (Table A, Appendix A) early in the process. This material was obtained from the Canadian Environmental Assessment Agency

Issues [Identified in the <i>Proposed Terms of Reference</i> (Conservation Ontario, May 19, 2000; Approved September	Outcomes [As reflected in this Class EA document]				
9) Operation, Maintenance & Retirement of Structure: Definitions and Examples - The definitions for operation, maintenance and retirement were examined and assessed against present-day activities. Consideration was given to whether examples were necessary.	- the definitions were considered to be clear and appropriate and examples were considered unnecessary. Additional direction is provided to Conservation Authorities through the following addition to Section 8.0: Conservation Authorities shall endeavour to review all opportunities for incorporating environmental enhancements as part of project operations, maintenance or retirement activities (e.g., using materials of equal or better properties, etc.).				
10) Proponency under this Class EA	- updated and clarified in Section 2.4 "Proponents of the Class EA"				
Increasing Efficiencies while Protecting the Environment					
Detailed Environmental Analysis Considered a matrix as a tool for Conservation Authorities to record analysis and to illustrate link between detailed environmental analysis and monitoring and documentation	- included a matrix as a tool to assist Conservation Authority staff (see Table 3)				
2) Master Planning Option - Considered opportunities for and whether a "sub/watershed master plan option" in the Class EA could increase efficiencies for the proponent Conservation Authority project manager by allowing the sub/watershed planning process to meet the requirements of the Class EA.	Master planning option has not been included because the watershed/subwatershed and shoreline management planning processes are undertaken at a broader scale and scope then the defined class of <i>undertakings</i> . It was considered that the best efficiencies can be achieved by ensuring that these broader planning initiatives involve the public and other agencies so that there is an awareness and knowledge of the problem situations. This knowledge base should result in improved efficiencies when implementing the Class EA process for a specific project. This is stated in Section				
 3) 45 (calendar) Day Review Period Number of Conservation Authorities raised concerns with the length of the review period (in terms of project delays) and felt that 30 calendar days was adequate time for public review. Review periods of other agencies were considered and 30 days was confirmed as a standard length of time. 	- 30 days is provided for review periods in: Section 7.0 "Provision for Changing Project Status (Part II Order)", Section 3.7.2.1 "Project Plan", Section 3.7.2.2 "Environmental Study Report", Section 3.8 and Appendix E				

Outcomes Issues [Identified in the Proposed Terms of [As reflected in this Class EA Reference document] (Conservation Ontario, May 19, 2000; Approved September 4) Class EA Effectiveness Monitoring by Proponent Agency - amendments made to Section 10 "Class EA Effectiveness Monitoring and Reporting" including the - The Class EA process was initiated 46 times between supporting cross-references to other Sections in this 1993 and 1996 and has been initiated 5, 2, and 2 times in Class EA which are noted in Section 10.0 1997, 1998 and 1999 respectively. For purposes of reviewing the 1993 Class EA, information was collected by detailed surveys in 1998 and 1999. As indicated above, there was limited activity under the Class EA. The MOE requires that all Parent Class EAs include a well-defined annual monitoring and reporting program. 5) Class EA Amending Procedure - Based upon the responses received from the - addressed in Section 11 Conservation Authorities and the external stakeholders, the Class EA process is working well. An approval - approaches taken by other agencies were examined and the period of 5 years for the Class EA is too short and Municipal Engineers Association example was followed unnecessary when one considers the fourteen years of - references to an approval period of five years have experience in using the Class EA approach to flood been deleted and replaced with an open ended and erosion control projects, the anticipated limited approval subject to monitoring and reporting use of the Class EA in the future, and the process requirements outlined in Section involved in renewing the approval.

10.0